

SCOTTSDALE BEFORE AND AFTER DEVELOPMENT: IN PICTURES

JANUARY 2018



BEFORE AND AFTER DEVELOPMENT: IN PICTURES JANUARY 2018

CITY COUNCIL

Mayor W.J. "Jim" Lane
Suzanne Klapp
Virginia Korte
Kathleen Littlefield
Linda Milhaven
Guy Phillips
David Smith

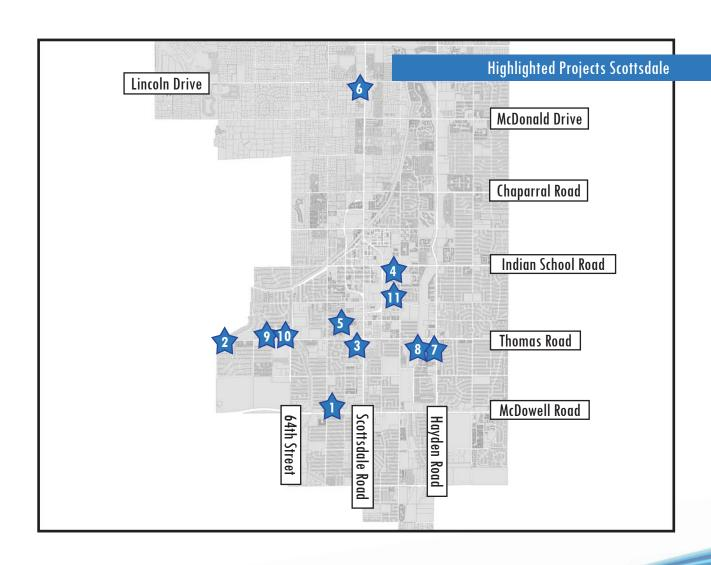
CITY MANAGER

Jim Thompson

PROJECT STAFF

Randy Grant, Planning and Development Director
Tim Curtis, AICP, Current Planning Director
Jeff Ruenger, Planning Administration Manager
Steve Venker, Planning and Design Services Manager
Erin Perreault, AICP, Long-Range Planning Manager
Kristi Perikly, GISP, Graphics Designer
Casey Steinke, Associate Planner


The following are examples of recently completed projects that represent revitalization and economic growth in Scottsdale. This report is one of a series that is produced periodically to highlight projects throughout the community where significant reinvestment is occurring. These projects resulted as the specific combination of private investment and adherence to the City of Scottsdale's quality design guidelines and expectations.





Aire on McDowell


A new residential subdivision with 81 lots on approximately 6.86 acres, located near the northeast corner of 68th Street and McDowell Road.



Renovations including new exterior building elevations and landscaping located near the southeast corner of 56th Street and Thomas Road.



side and new landscaping, located near the southwest corner of Scottsdale Road and Thomas Road.



located at the southeast corner of 75th Street and 2nd Street.



near the southwest corner of Scottsdale Road and Earll Drive.



Site and facade improvements for a new restaurant and other retail spaces at an existing shopping center, located at the southwest corner of Scottsdale Road and Lincoln Drive.




buildings, located on the southwest corner of Hayden Road and Wilshire Drive.



Macallister | Scottsdale (west building)

A new 25-unit multi-family development with approximately 24,000 square feet of building area in two buildings, located on the southwest corner of Hayden Road and Wilshire Drive.




The Quad (partial west view)

A renovation of seven existing commercial buildings, including new landscaping and building elevations on a ±7.6-acre site, located near the northwest corner of 64th Street and Thomas Road.



The Quad (partial east view)

A renovation of seven existing commercial buildings, including new landscaping and building elevations on a ±7.6-acre site, located near the northwest corner of 64th Street and Thomas Road.



Treo

A new multi-family development with 24 detached, 3-story townhomes, consisting of approximately 48,000 square feet of building area, located near the northwest corner of Miller Road and Osborn Road.

PROJECT TEAM CONTACT INFORMATION

Jeff Ruenger
Planning Administration Manager
480.312.4208
jruenger@scottsdaleaz.gov

Kristi Perikly, GISP
Graphics Designer
480.312.2867
kperikly@scottsdaleaz.gov

