#### SCOTTSDALE CITY COUNCIL WORK STUDY MINUTES TUESDAY, MAY 10, 2016



#### CITY HALL KIVA 3939 N. DRINKWATER BOULEVARD SCOTTSDALE, AZ 85251

#### CALL TO ORDER

Mayor W.J. "Jim" Lane called to order a Work Study Session of the Scottsdale City Council at 6:35 P.M. on Tuesday, May 10, 2016, in the City Hall Kiva.

#### ROLL CALL

<u>Present</u> :	Mayor W.J. "Jim" Lane Vice Mayor David N. Smith Councilmembers Suzanne Klapp, Virginia L. Korte, Kathleen S. Littlefield, Linda Milhaven, and Guy Phillips
<u>Also Present</u> :	Acting City Manager Brian Biesemeyer City Attorney Bruce Washburn City Treasurer Jeff Nichols City Auditor Sharron Walker City Clerk Carolyn Jagger

#### **MAYOR'S REPORT**

Mayor Lane honored Navy Seal Charles Keating IV, who died May 3, 2016, in Iraq.

#### **PUBLIC COMMENT**

- Nick Labadie spoke in support of the proposed parking solutions (Item 2), including additional signage and enforcement.
- Fred Unger stressed the importance of parking enforcement (Item 2).

### 1. Preserve Endowment Concept Update

Request: Presentation, discussion, and possible direction to staff regarding a ballot measure seeking voter approval to change the use permitted for the Preserve tax to include an endowment for future operating, maintenance, and research costs.
 Presenter(s): Kroy Ekblaw, Preserve Director
 Staff Contact(s): Kroy Ekblaw, Preserve Director, 480-312-7064, <a href="https://kekblaw@scottsdaleaz.gov">kekblaw@scottsdaleaz.gov</a>

<u>NOTE:</u> MINUTES OF CITY COUNCIL MEETINGS AND WORK STUDY SESSIONS ARE PREPARED IN ACCORDANCE WITH THE PROVISIONS OF ARIZONA REVISED STATUTES. THESE MINUTES ARE INTENDED TO BE AN ACCURATE REFLECTION OF ACTION TAKEN AND DIRECTION GIVEN BY THE CITY COUNCIL AND ARE NOT VERBATIM TRANSCRIPTS. DIGITAL RECORDINGS AND CLOSED CAPTION TRANSCRIPTS OF SCOTTSDALE CITY COUNCIL MEETINGS ARE AVAILABLE ONLINE AND ARE ON FILE IN THE CITY CLERK'S OFFICE. McDowell Sonoran Preserve Chair Bob Frost gave a presentation on the McDowell Sonoran Preserve Commission's recommendations.

Preserve Director Kroy Ekblaw gave a PowerPoint presentation (attached) on the Preserve endowment concept.

Former McDowell Sonoran Preserve Chair Jim Heitel gave a presentation on the Preserve endowment concept.

Council requested further detailed analysis and refinement of the endowment concept, research to include Preserve staff and the offices of the City Attorney, City Treasurer, and City Clerk, with focus on the legal and financial considerations of existing bond obligations, investments, elections law, election language, and election timing.

Councilmembers offered the following suggestions:

- Schedule the endowment concept research discussion for the same Work Study Session as the May 3 citizen petition so that they can be considered together.
- Research and provide information on paying off the Preserve bonds early.
- Research and provide information on ending the food sales portion of the Preserve tax.

#### 2. Northeast Downtown Parking Deficiency Solutions Update

**Request:** Presentation, discussion, and possible direction to staff regarding short-term and long-term solutions to daytime parking deficiencies in Downtown Scottsdale, east of Scottsdale Road and north of Third Avenue.

**Presenter(s):** Danielle Casey, Economic Development Director

Staff Contact(s): Paul Basha, Transportation Director, 480-312-7651,

<u>pbasha@scottsdaleaz.gov;</u> Danielle Casey, Economic Development Director, 480-312-7601, <u>dcasey@scottsdaleaz.gov</u>

Economic Director Danielle Casey and Transportation Director Paul Basha gave a PowerPoint presentation (attached) on northeast Downtown parking deficiency solutions.

Council suggested:

- Expanding trolley service to include an "express route," and exploring funding options that would provide for contributions from employers and landlords who benefit from the expanded service to help offset the increase in the trolley operating costs.
- Implementing two-hour parking and P-3 permit parking.
- Adding an additional parking enforcement position without increasing the budget.
- Issuing a privately designed and funded parking structure Request for Proposal (RFP), and asking respondents to reply with the maximum number of parking spaces they can provide.
- Exploring costs for augmenting existing signage and quickly making improvements to signage using existing resources.
- Exploring costs associated with parking apps to include space sensing technology.

#### Mayor and Council Items - None

Scottsdale City Council Work Study Tuesday, May 10, 2016

Minutes Page 3 of 4

#### ADJOURNMENT

The Work Study Session adjourned at 8:06 P.M.

SUBMITTED BY:

Corole 0

Carolyn Jagger City Clerk

fure 7,2016 Officially approved by the City Council on

Scottsdale City Council Work Study Tuesday, May 10, 2016 Minutes Page 4 of 4


#### CERTIFICATE

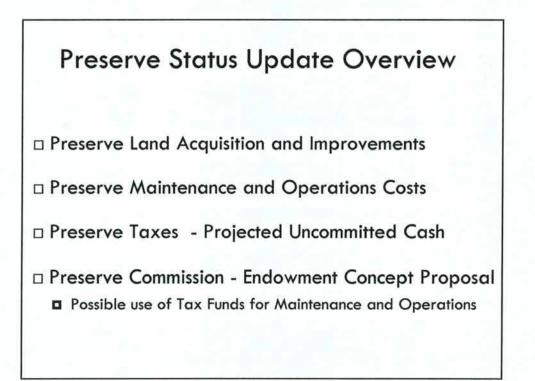
I hereby certify that the foregoing Minutes are a true and correct copy of the Minutes of the Work Study of the City Council of Scottsdale, Arizona held on the 10<sup>th</sup> day of May 2016.

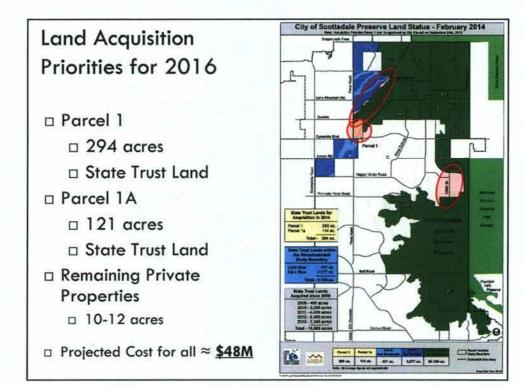
I further certify that the meeting was duly called and held, and that a quorum was present.

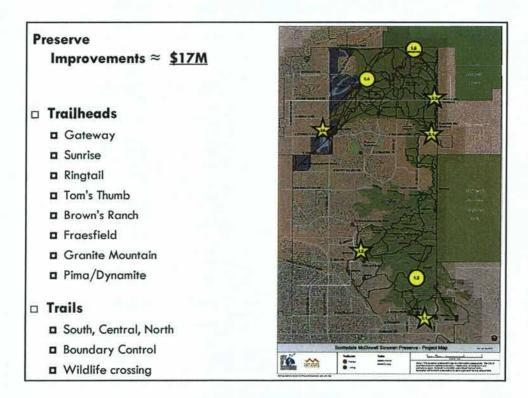
DATED this 7<sup>th</sup> day of June 2016.

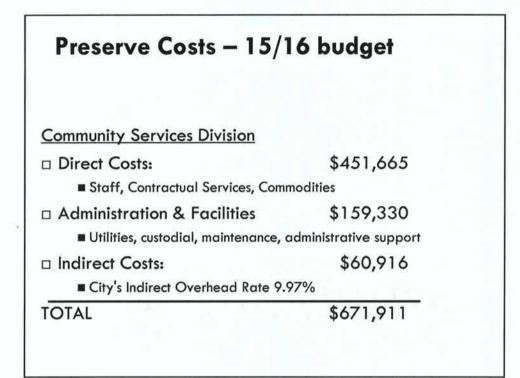
Carolyn Jagger, City Clerk









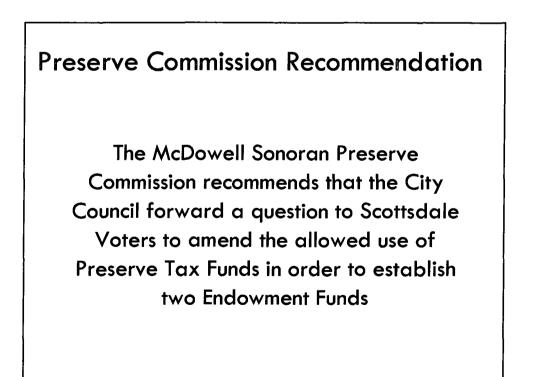


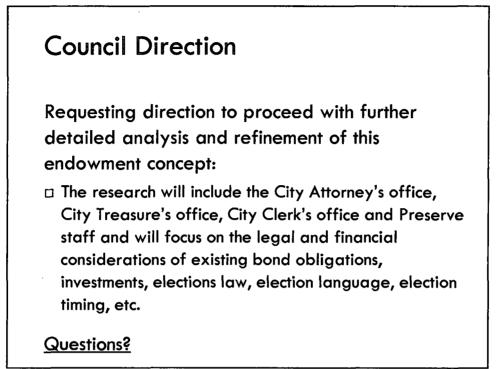
Detail of Preserve Tax Funding and Endowment Concept Costs *Dollar figures will vary based upon sales tax collections, bond interest rates and rates of returns and final costs of land acquisitions and improvements.	Current Projections	Early Bond Payoff	Early Bond Payoff & NO Tax on Food	
Current projected uncommitted cash from Preserve Taxes thru 2034	<u>\$178M*</u>	\$185M*	\$142M	
Current projections for planned land acquisitions and improvements 1. Planned Land Acquisitions - \$48M* projected 2. Planned Preserve Improvements - \$17M* projected	-\$65M*	- \$65M*	- \$65M	
Projected uncommitted cash after planned land acquisitions and improvements	\$113M*	\$120M*	\$77M	
Projected Use of Remaining Uncommitted Cash from Preserve Taxes.	<u>\$113M*</u>	\$120M*	\$77M	
1. Preserve operations & maintenance annual annuity (or similar) Estimated @ 3% =\$1M*/yr in perpetuity If approved, concept anticipates fund expenditures to be reviewed through the yearly City budget process	-\$34M*	-\$34M*	-\$34M	
2. Research & education annual annuity (or similar) Estimated @ 3%= \$120K*/yr in perpetuity If approved, concept anticipates a process for yearly award of funds to include: a. Projects to be based on Ecological Resource Management Plan b. Grant funding thru the yearly City budget process: ✓ Requires support from the Conservancy Field Institute ✓ Requires recommendation from: MSPC, Preserve Director, City Manager and City Treasurer ✓ Requires approval by City Council	-\$4M*	-\$4M*	-\$4M	
Remaining Uncommitted Cash for Preserve Land and Improvement Uses	\$75M*	\$82M*	\$39 M	

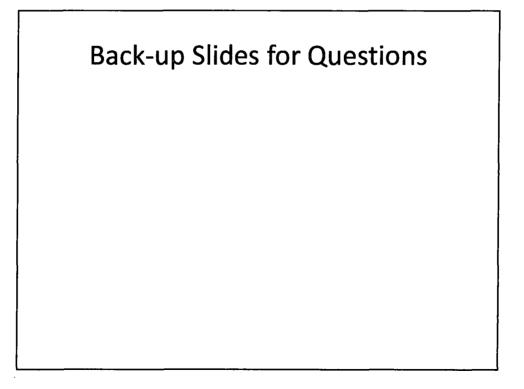
# Key Preserve Commission Goals for Endowment Concept

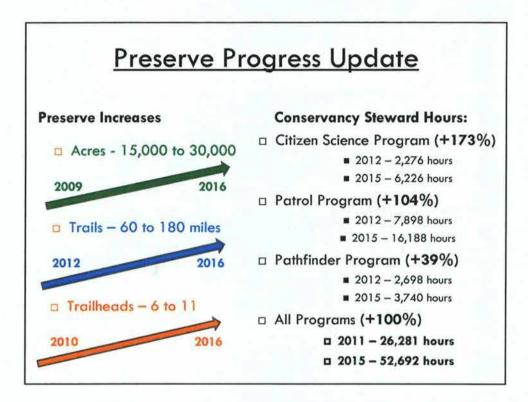
Bond Obligations – Must remain first priority for tax funds

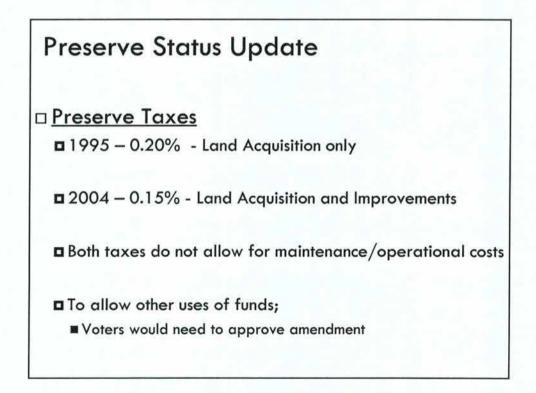
- I No new or additional tax obligation
- Insures sustainable resources for future Preserve
   Operations and Maintenance needs
- Dedicated source for promotion and education funding
   Residents/users/tourists protect/manage Preserve
- Remove \$750K-\$1.25M annual city budget obligation
   General fund reduction estimated to start in 2032
- Limited uncommitted cash and high value of remaining lands, reduce likelihood of additional large acquisitions









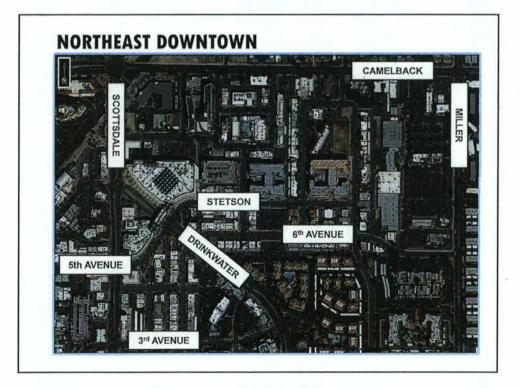


# City Council- Study Session Direction <u>Priorities for Preserve Commission:</u>

May 2014:

- ✓ Continue pursuit of Parcels1, 1A and remaining Private Properties
- Monitor projections for revenues and expenditures
- Evaluate and consider options for uses of any "extra" dollars not needed for land or improvements, such as:
  - Long term operations and maintenance costs
  - Education, research, promotion/awareness of Preserve
- □ June 2015 CC Direction to assess impacts of alternatives
  - \* Early payoff of Preserve Bonds
  - \* End Food Sales portion of Sales Tax collection for Preserve

# ltem 2 Downtown parking Solutions: Additional Analysis results City Council Work Study Session May 10, 2016



### **OVERVIEW**

- Prior Council Direction
- Survey Results
  - Trolley Expansion Analysis
  - Permit Parking for P-3 Analysis
  - Shortened Hourly Limits Analysis
  - Parking Structure Feedback and Analysis
- Next Steps

### **PRIOR DISCUSSION**

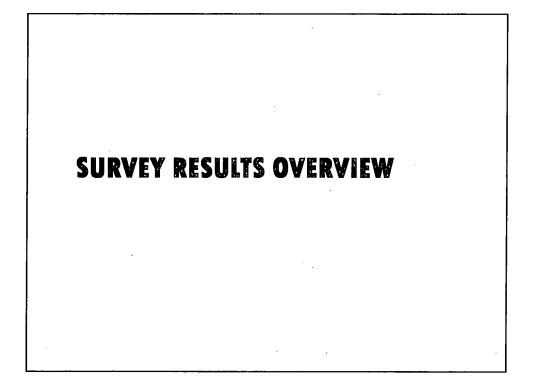
- Downtown Parking History
- Current Challenges
- Parking Data
- Short-term Recommendations
  - Begin Downtown Trolley at 5 a.m.
  - Change 3-hour Parking Limit to 2-hour
  - Permit Parking for P-3 Properties
- Mid-term Recommendations
  - Parking Garage Development

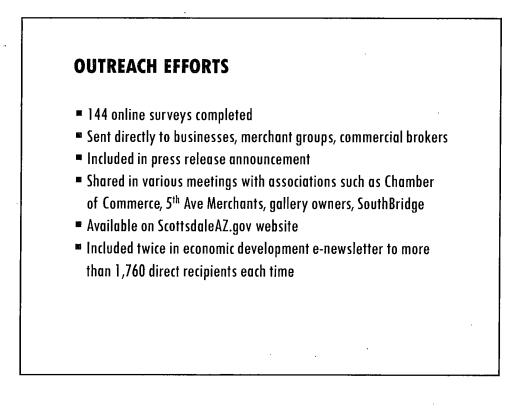
### **PRIOR DISUCSSION – CONTINUED.**

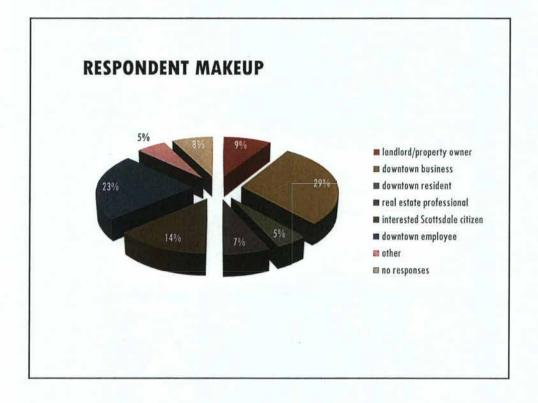
- Reviewed parking occupancy data
- Nationally businesses are using less sq. ft. per employee
- Competing cities have:
  - Lower parking requirements
  - Subsidized parking availability
  - Enforcement / paid parking
  - More transit options

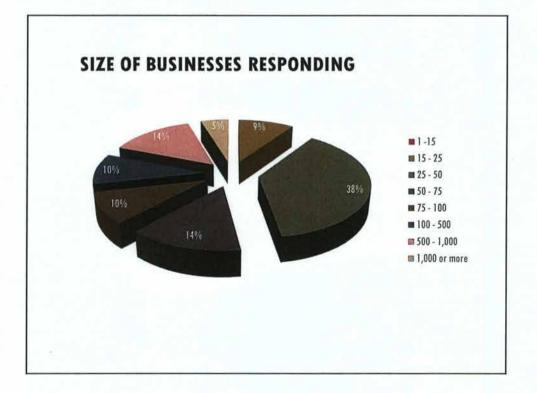
### **MULTIPLE SOLUTIONS NECESSARY**

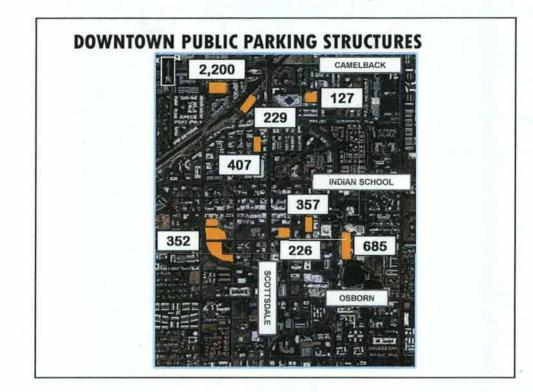
- Change parking behaviors
- Increase enforcement
- Increase transit
- Encourage businesses to promote and incent transit use
- Pursue new parking structures



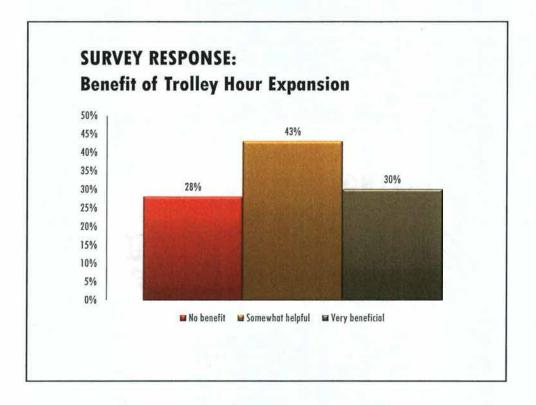


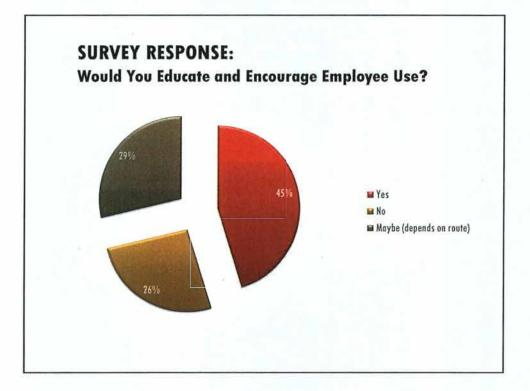






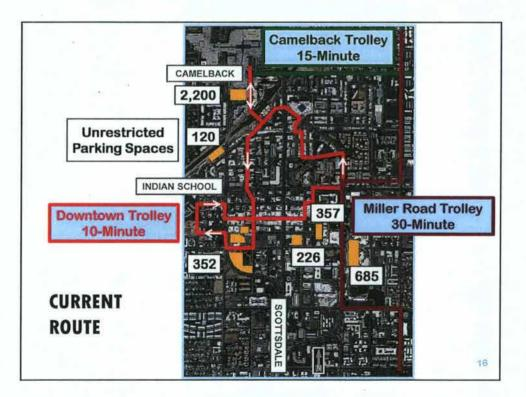
# **TROLLEY ROUTE EXPANSION**



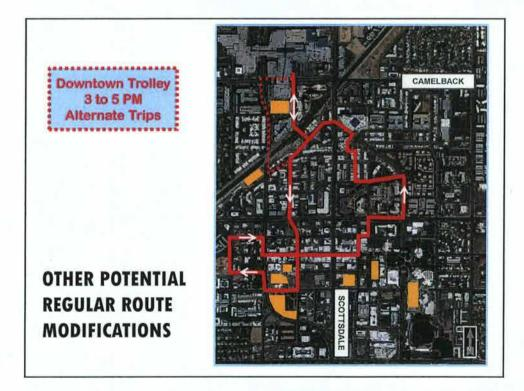


### **RECOMMENDATION / UPDATE**

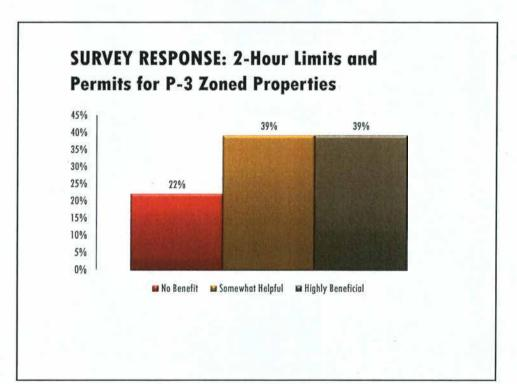
- Create an 'express route' to run from 5 a.m. to 10 a.m. Monday through Friday beginning July 2016
- Funds to be included in the FY 2016/17 Operating Budget
- Initiate outreach to educate employers/employees on route and unrestricted parking availability
- Provide update on ridership to City Council at mid-fiscal year




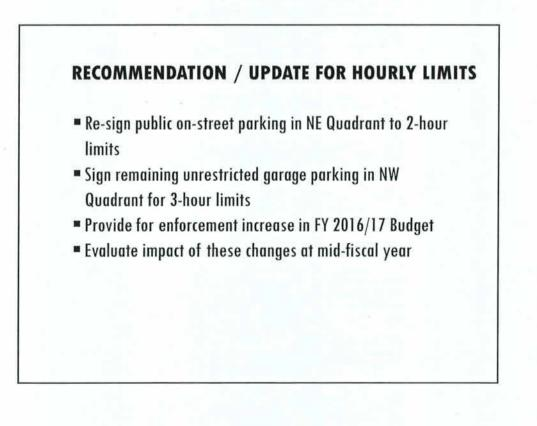




# REDUCED PARKING TIME LIMITS & PERMITS FOR P3 ZONED PROPERTIES



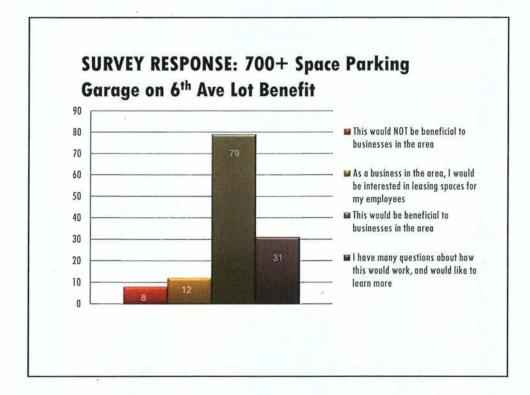




# RECOMMENDATION / UPDATE ON P3 ZONING PERMITS

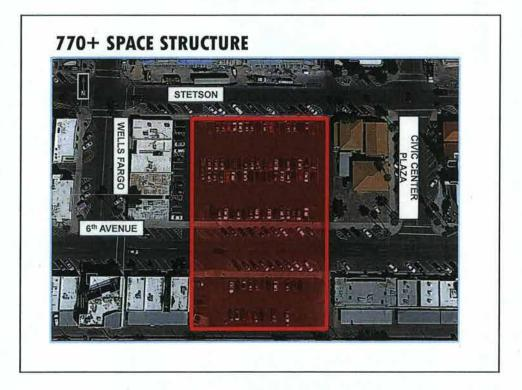
- <sup>a</sup> Pilot program process and guidelines to be created
- If permits are free, no legislative action required
- Promotion of opportunity through direct outreach to P3 Zoned Properties
- Educate occupants about trolley express route option
- Evaluate impact of these changes at mid-fiscal year

# **PARKING GARAGE DEVELOPMENT**





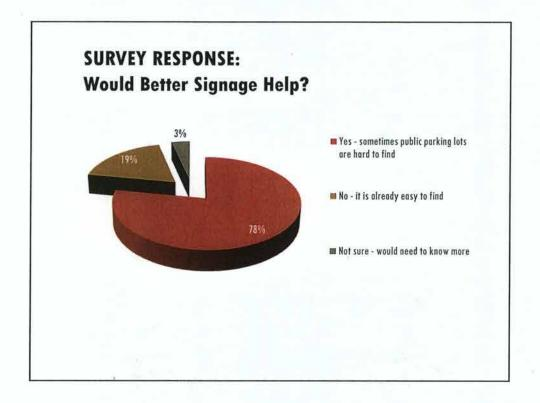


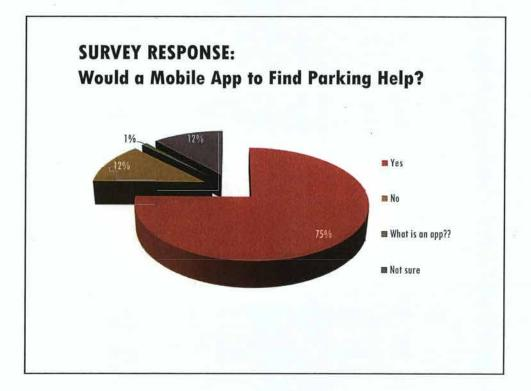


### **RECOMMENDATION / UPDATE**

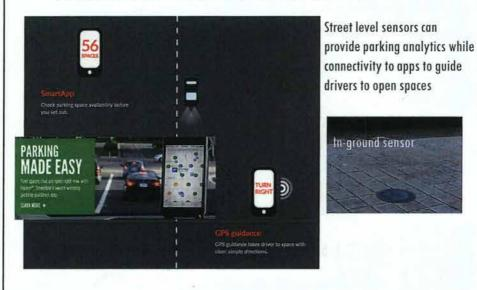
- Privately designed and constructed
- Request for Proposals under review by Walker Consultants
- Council review and approval of any contract would be required
- Development will likely include:
  - Abandon portion of 6th Avenue from Wells Fargo Avenue to Civic Center Plaza
  - Rezone of structure height from 36 feet to 66 feet

# ADDITIONAL SUGGESTIONS: WAYFINDING AND PARKING APP





## PARKING APP AND SENSOR EXAMPLES

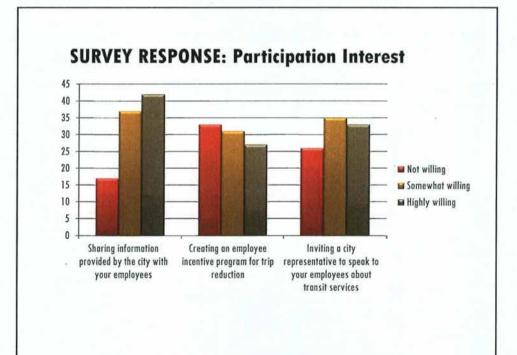


## **RECOMMENDATIONS / UPDATES**

- SIGNAGE:
  - Staff exploring costs for augmenting existing signage
  - Comprehensive review and possible update to Downtown wayfinding to coincide with Downtown Scottsdale 2.0 Study
- PARKING APP:
  - Staff exploring costs and potential for app use similar to benchmark communities
  - Exploring usage of in space sensors and lot counters to offer in-app information on available spaces

# ADDITIONAL QUESTION: MASS TRANSIT PARTICIPATION

Stakeholder Input, Recommendations

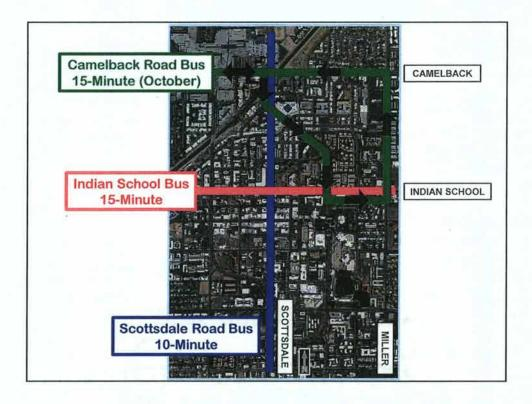


### **SEEKING DIRECTION FOR ADVANCING:**

- Downtown Trolley \$200,000 for hours expansion in FY 2016/17 budget
- Two-hour and Permit Parking
  - Funding (for staff) and launch of additional enforcement in FY 2016/17
  - Begin free permits for P-3 Credits in fall 2016
- Privately funded parking structure RFP
  - Completing and advertising Request for Proposals
  - Beginning abandonment of 6th Avenue and rezoning
- Further exploration of costs associated with enhanced signage and parking app to include space sensing technology

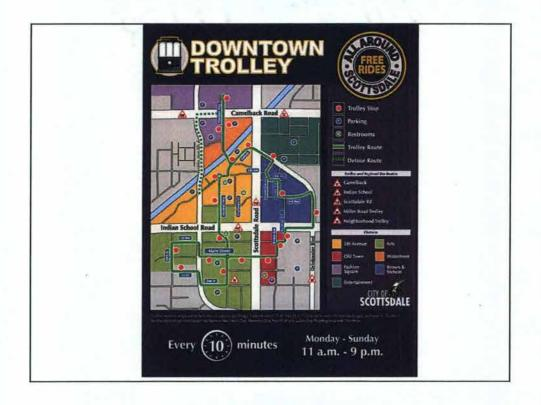
# QUESTIONS?

Thank you.









	DO	WN1	UW	IN	-1 -25A	
	PIII	RIIC	PAR	RKIN	G 🗱	
		PEI C	1 41			
	SPA	CES				
fantiller	Tetal per	Deptions	Night and	3 hour spaces	Lacation Name	
	Location	Igenan	Westwood .			
1	2300	2305	2300	187	Nordstrum's Parking Garage	A REAL PROPERTY AND A REAL
2	200	4	300	-	Weterfount Druberground Perking	E CAMELBACK RD
1	284	170	284	52	South Briefen Underground Parking Orahaman Count North Lat	HARMEN HER THE CARD AND AND AND AND AND AND AND AND AND AN
1	10	18	14		Owformen Court South Lot	
1	438	409	408	223	S"-5" Are Gauge	
2	138	11.8	226		Rose Garden Lot	
	20	\$27	327	46	Scottadele Calleria Corporate Certer Gerbye	
	71	72	71	1	Stateon - Wells Fargo Lot	
10	22	22	21	22	Sheeman Lac	
11	н	36	16	-	6 - Wells Fargo Dirt Lot	
52	6	-			Crech House Lot	
13	51	52	53		3" Ave Lot Main Street Plans Underground	
14	330	1.90	190	1	Main Screet Plans Underground Ferking	
13	56	55	55		Stagebrush Thuster Lot	E NIDAN SCHOOL
15	127	127	127		Goldenter Curve Lot	
17		-	6	1	Goldwater-Acettadels Lot	
18	30	50	50	2	Drinkweise-Chie Cantor Let	
19	118	214	238		Stadium Lot	
20	182	182	182	230	Audios Center Lot	25
21	685	115	685	150	Library Garage	
22	54		- 14		ChyHeliLat	
25	108	304	106		One Dels Cantar Lot	
24	33	22	22	1	Community Design Readle Lot	20
25	128	\$25	129	-	Proper wood Lot	
26	368	358	22	120	Chil: Cardar Mall Barryn Les Oficia Lot	State in the second
20	71	71	71	22	Civic Centar West Lot	
20	72	234	224		Civic Center West Lot Old Town Cornel	THE OWNER AND
~					Underground/Surface Garage	
30		-		-	Stature-Orinkanter Let	
23	9	7	7	1	5"-Critrigentar Lot	Mastine
52	107	0	207		Scottarbale Balleria Corporate Cantar North Lot	the second se
futale	8730	4523	\$258	354		