

Corridor Improvement Study

Corridor Information

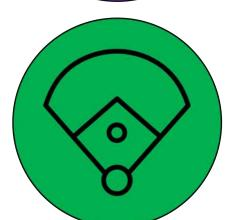
The City of Scottsdale is conducting a study to evaluate connectivity improvements for pedestrians and bicyclists to 100th Street and the Central Arizona Project (CAP) Canal pathway. The corridor extents are the intersection of 100th Street & Frank Lloyd Wright Boulevard to the intersection of 92nd Street & Frank Lloyd Wright Boulevard. The CAP canal runs parallel to 100th Street offset approximately 1,100 feet northeast.



The 100th Street corridor is roughly **1.5** miles long with a **5-lane** cross-section.



100th Street supports a capacity of **29,000** vehicles. A daily traffic volume of **8,040** vehicles per day was recorded in November 2023. 100th Street is currently underutilized at a capacity of **28%**.



The surrounding area includes recreational parks, commercial businesses, schools, and a library.

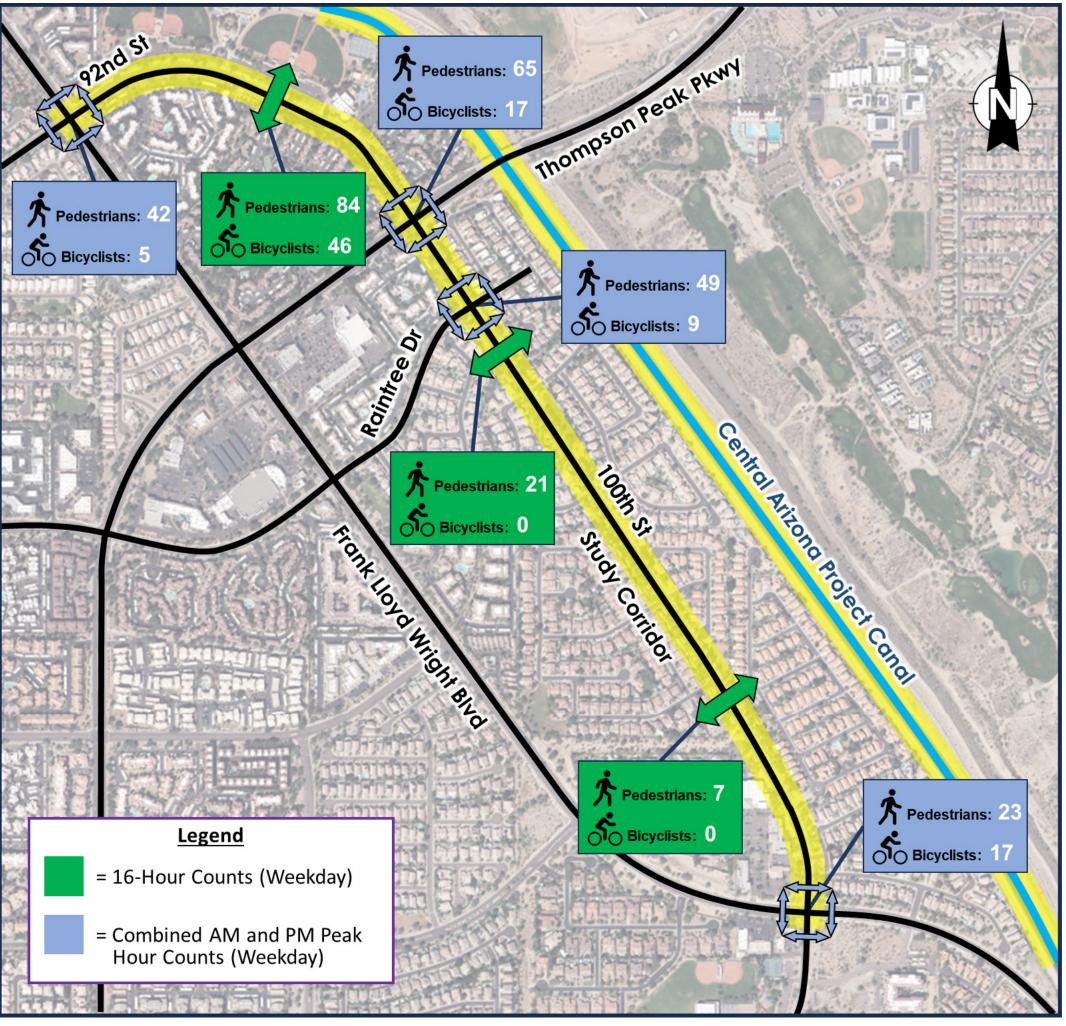


The **CAP Canal** provides an off-street path that connects to the Scottsdale bike and trail network. The path is also part of a planned regional connection.



Posted Speed Limit: 35 mph EB 85th Percentile Speed: 44 mph WB 85th Percentile Speed: 45 mph

Pedestrian & Bicyclist Weekday Volumes



*Volumes collected in November 2023

100th Street Cross-Section (6'-10'-10'-13'-10'-10'-6')



100th Street Midblock Pedestrian Crossing

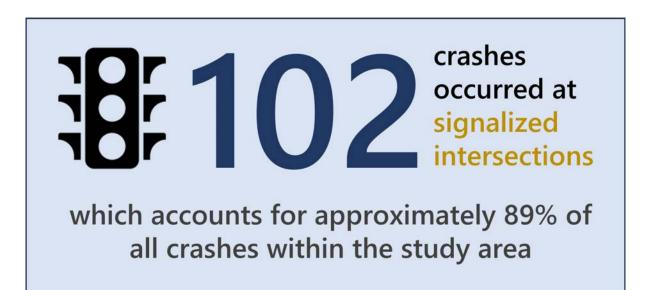


100th Street Crash Statistics













Corridor Improvement Study

Study Area Maps

Sidewalks, Bike Lanes, Pathways, and Surrounding Area **Traffic Signals and Crosswalks** WestWorld Reata Sports Reata Sports Complex Horizon Park Horizon Park Middle and High Legend Legend Bikeways + TOOKSK — 100th St Corridor Bike Lane TOOTH SK CAP Canal -- Bike Route Traffic Signals Paved Multi-Use Path Strank Hove Wright Blue Frank Hove Mright Blue — Trails Crossings Raintree Dr Raintree Dr **Activity Centers** Bridge Indian Bend Wash Path **Aquatic Center** Tunnel Commercial RRFB School + Pedestrian Refuge Parks + Raised Pedestrian Crossing + Redfield Rd Redfield Rd + Painted Crosswalk +Thunderbird Rd Thunderbird Rd Aztec Park Aztec Park Cheyenne Traditional School Cheyenne 0.2 mi 0.2 mi Traditional School

Corridor Improvement Study



Where do you want to walk or bike?

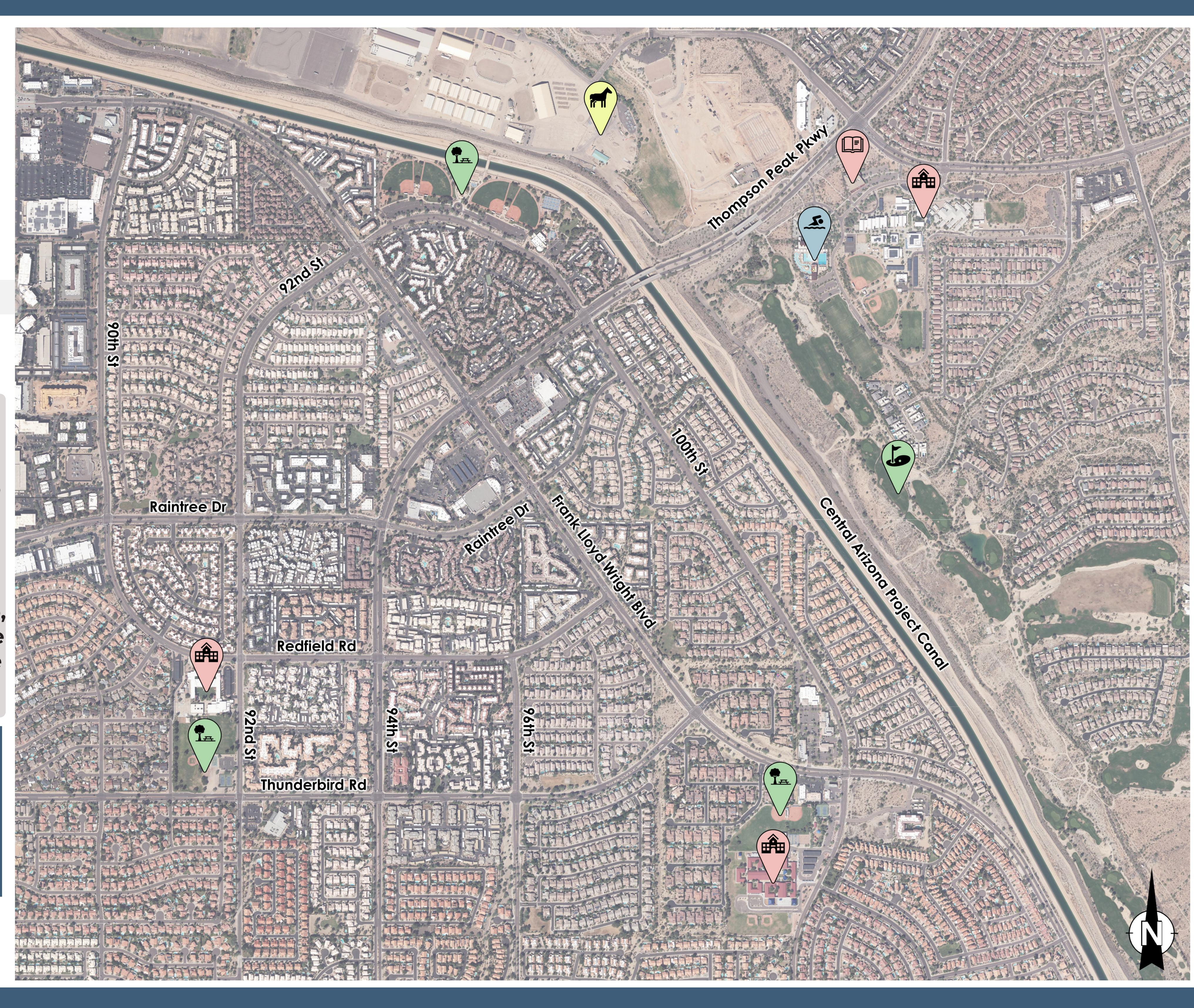
Please mark on the map where you would start and end your trip.

If your trip begins or ends outside of the map, indicate the point where you would enter/exit the map area.

LEGEND

ORIGIN:

DESTINATION:





Corridor Improvement Study

Please identify your Top 5 preferences for potential changes in the area

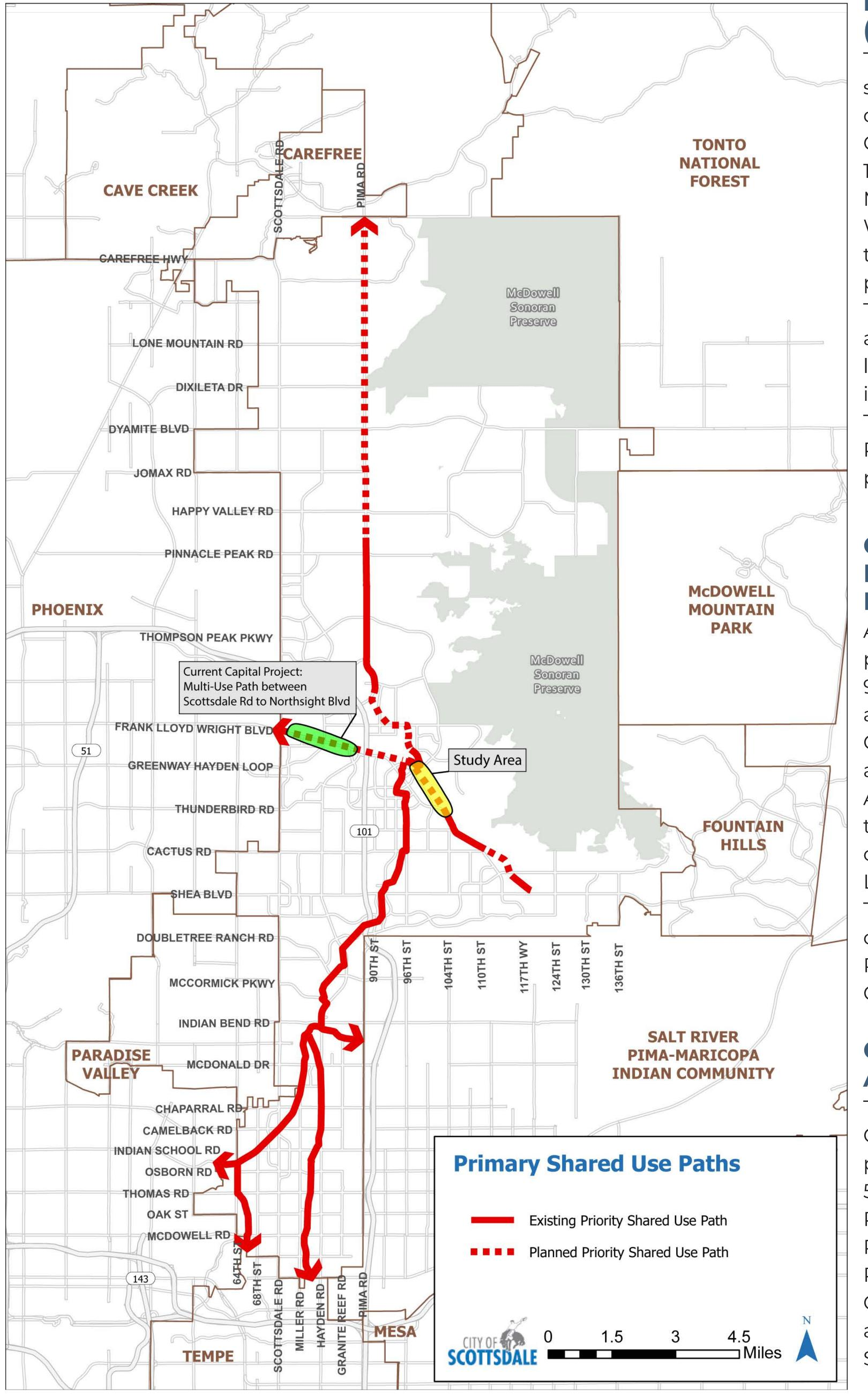
	Canal Path Improvements		Multi-Use Side Path	
INDIAN BEND WASH PATH ↑ Pathway Underpass Downtown → Civic Center Library Scottsdale Museum of Contemporary Art Indian School Rd. SCOTTSDALE PATHWAYS ARIZONA CANAL PATH ↑ Pathway Underpass Papago Park → Phoenix Zoo McDowell Rd. SCOTTSDALE PATHWAYS	Wayfinding Signs		Curb Extensions to Shorten Crossings	
The same of the sa	Speed Feedback Signs		Raised Crosswalks	
	Median Islands	CROSSWALK	Pedestrian Beacons / Signals	
	Seating		Street Lights	
	Buffered Bike Lanes		Trees / Shade Structures	
THE RESERVE OF THE PERSON OF T	Separated Bike Lanes		Other (Please use a sticky note to write your thoughts)	

Transportation Action Plan 2022



Bikeway Element - Primary Shared Use Paths

Three primary shared use paths serve as the spine and main linkages throughout Scottsdale: the Indian Bend Wash (IBW) Path, the Crosscut Canal Path/Arizona Canal Path and the Central Arizona Project (CAP) Canal Path. Each provides local and regional connectivity and is a high priority for implementation.



Indian Bend Wash (IBW) Path:

The IBW path runs north/ south and links to the city of Tempe and the town of Carefree. Approximately 15 miles of path exist from McKellips Road to the WestWorld area, which is the approximate center point of the IBW Path. The northern section is approximately 13 miles long, of which 3.5 miles is constructed between Trailside View and Pinnacle Peak Road, while the rest is planned.

Central Arizona Project (CAP) Canal Path:

As part of a regional planned path, Scottsdale's 9.2-mile planned path runs along the south side of the CAP Canal, primarily along adjacent developed land. Approximately 2.2-miles of the path are complete east of Loop 101 along the Frank Lloyd Wright Blvd. corridor. This path connects to city of Phoenix and the Salt River Pima-Maricopa Indian Community.

Crosscut Canal Path / Arizona Canal Path:

The 1.8-mile Crosscut
Canal Path connects to a
path in Tempe and to the
5.8-mile Arizona Canal
Path, which connects to
Phoenix and the Salt River
Pima Maricopa Indian
Community. Both canals
are paved throughout
Scottsdale.



Corridor Improvement Study


Study Purpose and Schedule

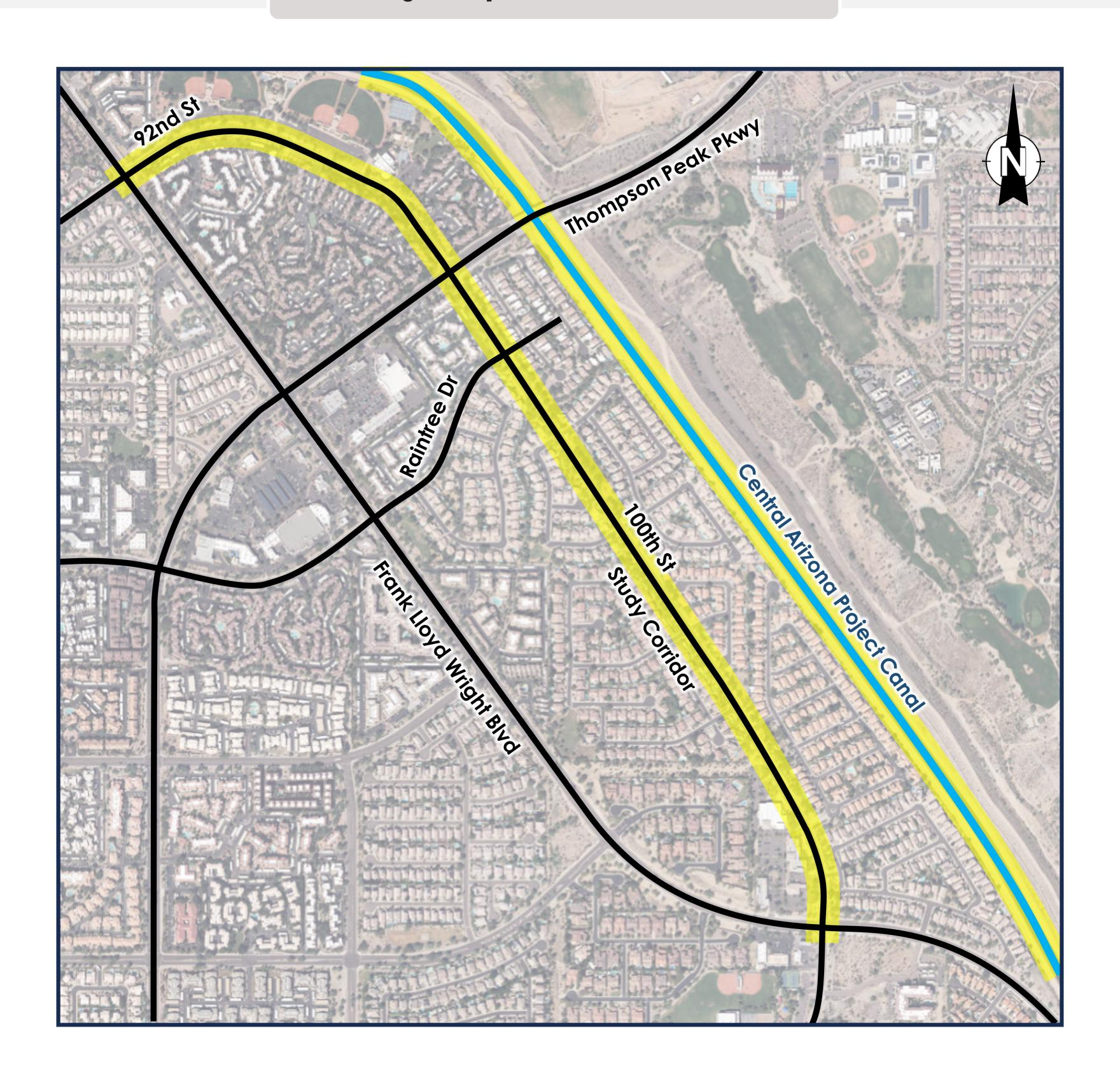
The study will evaluate a 2-mile segment of the planned Central Arizona Project (CAP) Canal shared use path corridor including a 1.5-mile path along the east side of the 100th Street from the intersection of 100th Street and Frank Lloyd Wright Boulevard.

Potential bike and pedestrian improvements will be evaluated along the corridor and design concept drawings will be created to support them.

The study is funded by the Maricopa Association of Governments Design Assistance Program with Y2K Engineering serving as the study consultant.







There will be another set of public open house meetings in Spring 2024 when the draft study is completed.

After the study is complete, further design, construction, or implementation of any recommended improvements would require additional funding, public input, planning, and council approval.

For more information:
Go to **ScottsdaleAZ.gov**, and search "Bike and Pedestrian Study"

Questions? Please contact:
Susan Conklu at
SConklu@ScottsdaleAZ.gov