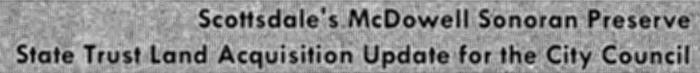






June 10th 2014







Kroy S. Ekblaw, Preserve Director

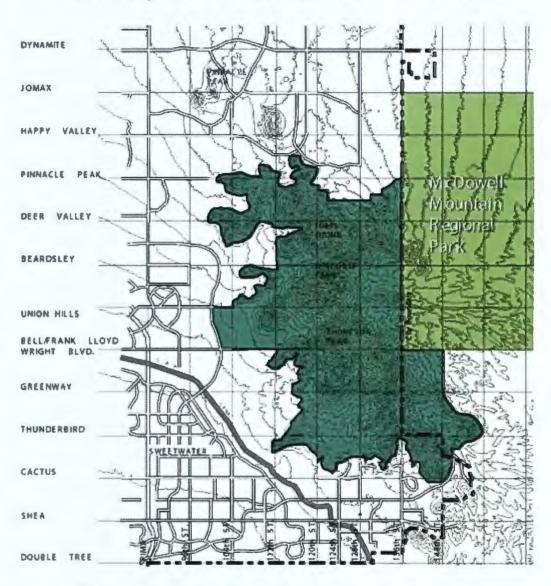
City of Scottsdale

ASLD Land Acquisition Update

- □ Background and History Preserve Land Priorities
- \Box City interest in $\pm/-400$ acres of State Trust Land
- ASLD interest in rezoning approximately 4,000 acres of Trust Lands in North Scottsdale
 - Based on the Commissioners order of August 2001
 - Rezoning to be consistent with General Plan
- □ July 2nd Council Meeting
 - Approval of Development Agreement
 - □ Initiation of cases

- Mid-1990's InitialRecommended StudyBoundary
 - McDowell Mountains
 - □ 16, 460 acres

January 1994 McDowell Sonoran Preserve



--- City Boundary



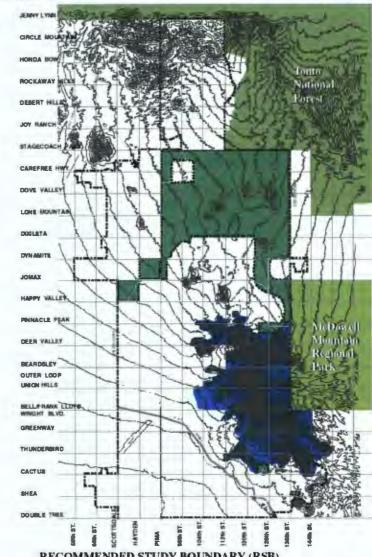
Revised 1/2007 Note: Locations are generalized



Original Recommended Study Boundary for the McDowell Sonoran Preserve: 16,460 ac.

- 1998 AmendedRecommendedStudy Boundary
 - Added NorthernDesert andMountains
 - 19,940 acre increase in size

RECOMMENDED STUDY BOUNDARY FOR THE MCDOWELL SONORAN PRESERVE





RECOMMENDED STUDY BOUNDARY (RSB) FOR THE MCDOWELL SONORAN PRESERVE: 36,400 ACRES



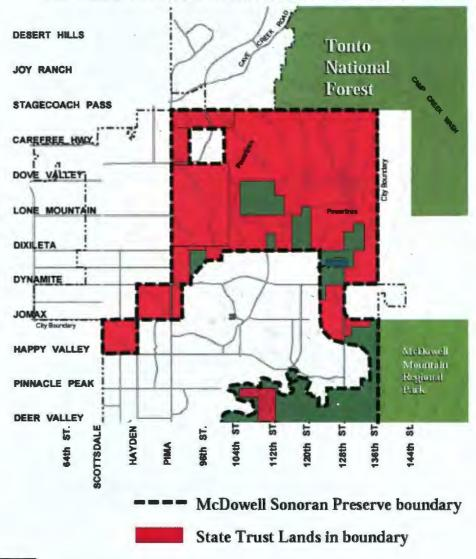
16,460 Acre Original Recommended Study Boundary Used from 1995 to 1998 for Expenditures of Voter Approved Sales Tax Revenues



19,940 Acre Expanded Recommended Study Boundary August 1998, Resolution No. 5143

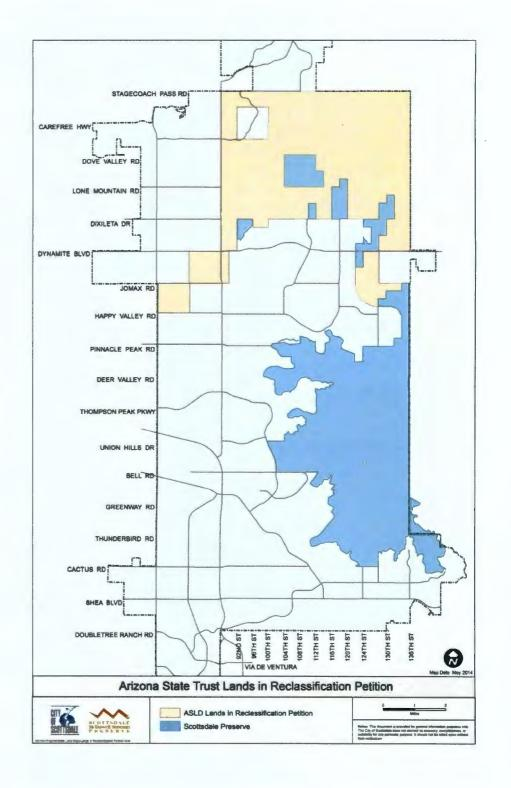
- AmendedRecommended StudyBoundary
 - Included large areas of State Trust Lands

STATE TRUST LANDS IN NORTH AREA OF MCDOWELL SONORAN PRESERVE



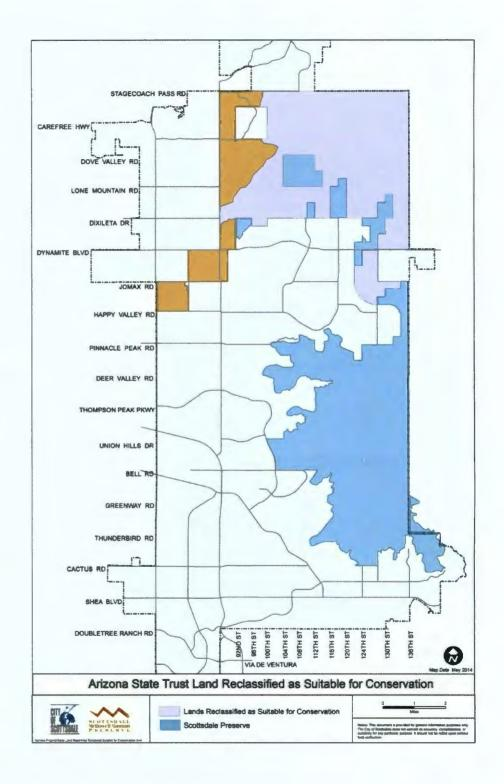


- City of Scottsdale
 - December of 1998 Filed application with ASLD
 - Request to reclassify lands as "Suitable for Conservation"
 - 16, 600 acres included in petition

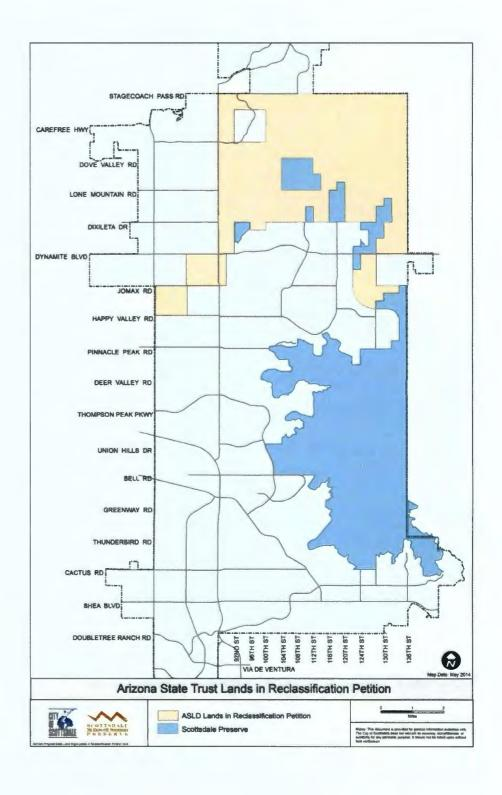


ASLD

- August 30, 2001 StateLand Commissioner issuedOrder #078-2001/2002
 - Reclassified over 13,000 acres as "Suitable for Conservation"
 - COS to work with ASLD to accommodate an enhancement of land values to justify the extent of reclassified lands



- 2001/2002 ASLD andCOS
 - Joint General Plan application
 - Included all 16, 600 acres included in petition
 - One year process
 - Cooperative effort with ASLD, COS and community



- Case 4-GP-2002
 - Approved by City Council October 29th, 2002

4-GP-2002
State Land Department/
City of Scottsdale
Joint Planning Effort

General Plan Amendment area
(State Trust Lands under State Land Commissioner's
Order #979-2001/2002)

Desert Foothills and Dynamite Foothills Character Area Plans Rural Desert Character gui delines apply *equestrian uses permitted

Proposed Land Use and Parcels

du/ec = dwelling unit(s) per sore

Rural Neighborhoods
Suburban Neighborhoods
Urban Neighborhoods

Mixed-Use Neighborhoods

Recorts/Tourism

Commercial Office

Employment

Netural Open Space

Developed Open Space (Parks)

Developed Open Space (Golf Courses)
Cultural/institutional or Public Use

Low Intensity Resort

Neighborhood Center (park, retall, office)

School/Educational Facilities

State Trust Land Classified as Open Space, but not limited to Open Space

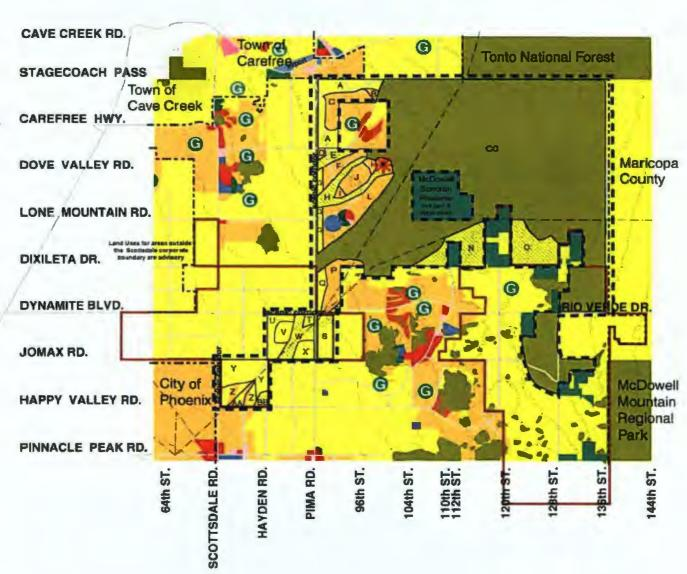
McDowell Sonoran Preserve (as of 4/2002)

--- City Boundary

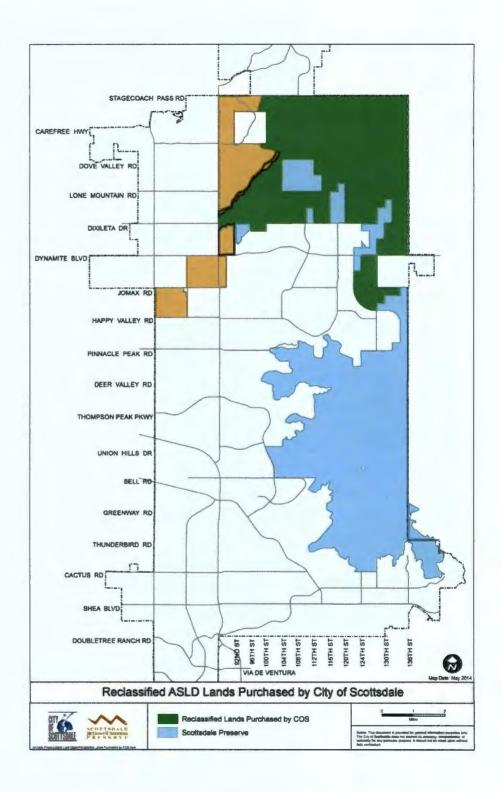


DRAFT

October 28, 2002

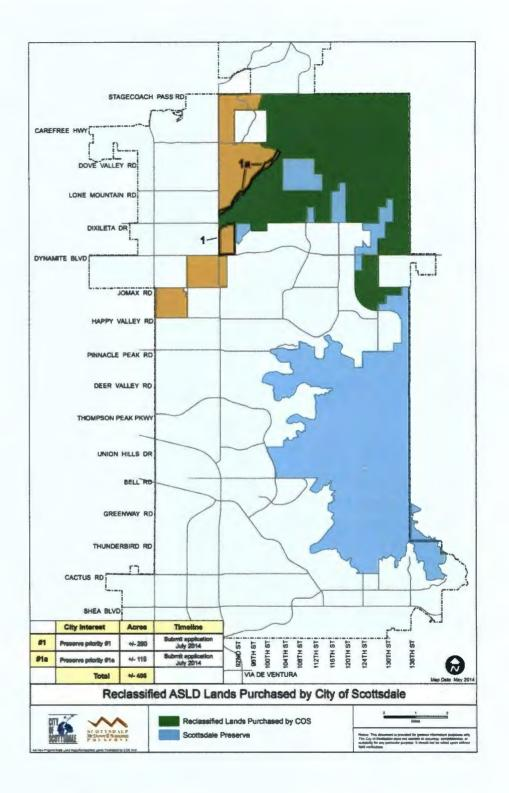


- City of Scottsdale
 - **2010 2012**
 - Acquired 6 parcels
 - Totaling 12,800 acres



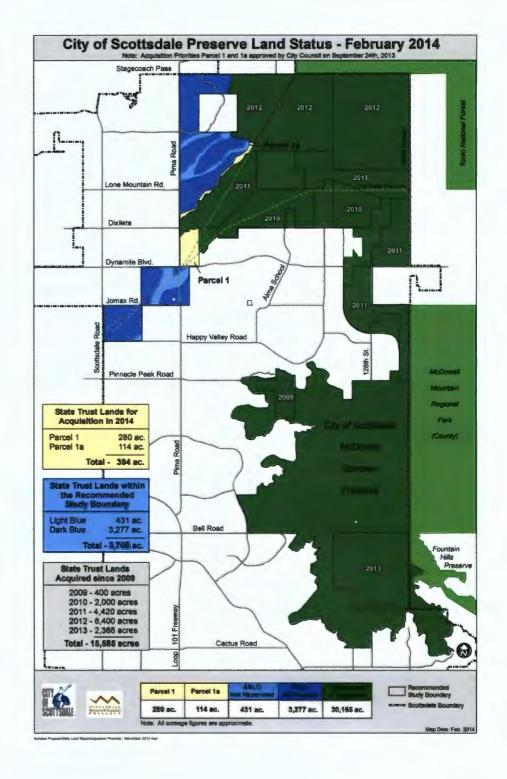
Preserve Priorities

- City of Scottsdale
 - Next priorities for land acquisition
 - Parcel 1 290 acres
 - Parcel 1A 114 acres



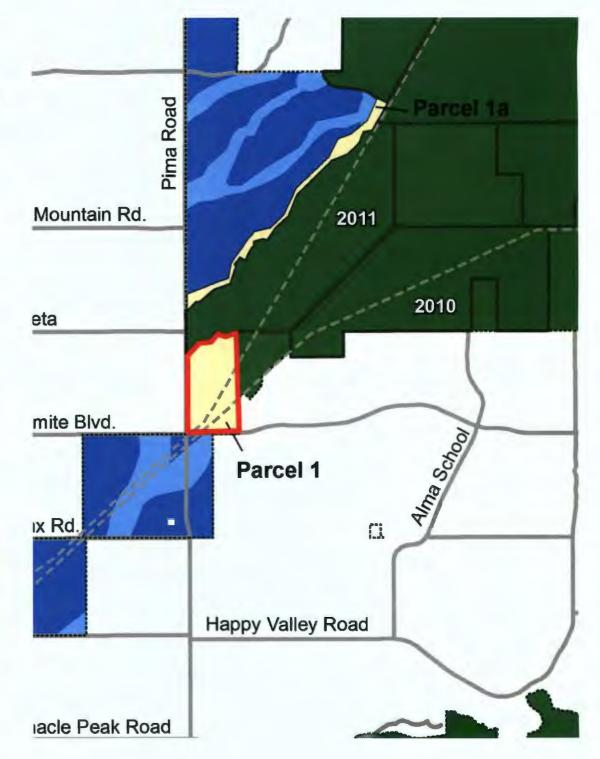
Land Acquisition Status 2014

- □ Dark Green (~30,165 ac.)
 - Protected through:
 - City Ownership
 - Zoning or Easements
- Recent Acquisitions
 - □ 2009 400 ac.
 - □ 2010 2,000 ac.
 - □ 2011 4,400 ac.
 - □ 2012 6,400 ac.
 - **2013 2,365**
 - \$250M total with \$86M in grants
- □ Future Acquisitions
 - □ 2014/5 +/-400 ac.



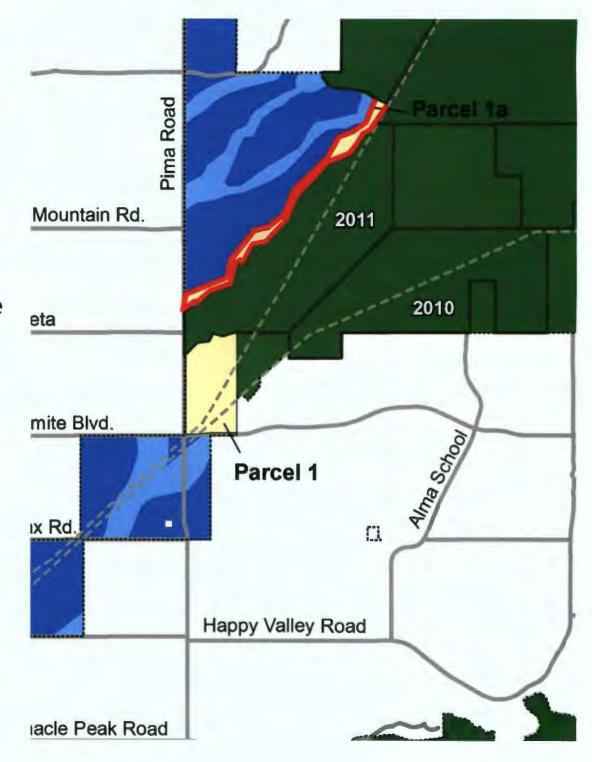
Land Acquisition Priorities for 2014-15

- □ Parcel 1- 290 acres
 - Link to existing Preserve land
 - Enhance habitat and sustainability
 - Expand passive recreational activities
 - Planned location for a Major Trailhead



Land Acquisition Priorities for 2014-15

- □ Parcel 1A 115 Ac.
 - Western edge and embankments of the Rawhide Wash
 - Buffering of the wash/habitat corridor
 - Expand passive recreational activities



ASLD Land Acquisition Update

- □ City interest in parcels 1 and 1A
 - September 24, 2013 City Council authorized staff to proceed with filing applications with Az. State Land department to begin process to acquire two parcels of State Trust Land
 - May 13, 2014 City Council reconfirmed priority of continuing pursuit of parcels 1 and 1A
 - On-going discussions with ASLD

ASLD Land Acquisition

- □ City interest in parcels 1 and 1A
- □ ASLD interest in rezoning the 4,000 acres remaining from original classification request
 - Consistent with Commissioners order of August 2001 expects COS to work with ASLD to accommodate an enhancement of land values to justify the extent of reclassified lands
 - □ Consistent with General Plan (Case 4-GP-2002)
 - ASLD will be requesting initiation of a zoning case
- □ COS will also initiate a zoning case for Preserve Lands
 - To be consistent with GP Conservation Open Space zoning

- □ Case 4-GP-2002
 - Approved by City Council October 29th, 2002

4-GP-2002
State Land Department/
City of Scottsdale
Joint Planning Effort

General Plan Amendment area
(State Trust Lends under State Lend Commissioner's
Order #978-2901/2002)

Desert Foothills and Dynamite Foothills Cherecter Area Plens Rural Desert Cherecter gui delines apply "equestrian uses permitted."

Proposed Land Use and Parcels

dulec = dwelling unit(s) per sore

Rural Neighborhoods
Suburban Neighborhoods
Urban Neighborhoods

Mixed-Use Neighborhoods Resorts/Tourism

Commercial Office

Natural Open Space

Developed Open Space (Parks)

Developed Open Space (Golf Courses)
Cultural/Institutional or Public Use

Low Intensity Resort sits to be determined

Neighborhood Center (perk, retail, effee) site to be determined

> School/Educational Facilities site to be determined

State Trust Land Classified as Open Space, but not limited to Open Space

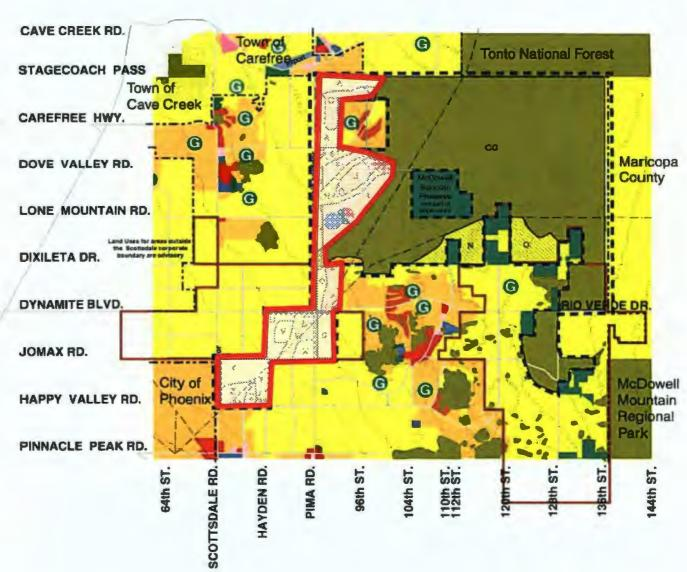
McDowell Sonoran Preserve (sa of 4/2002)

- City Boundar



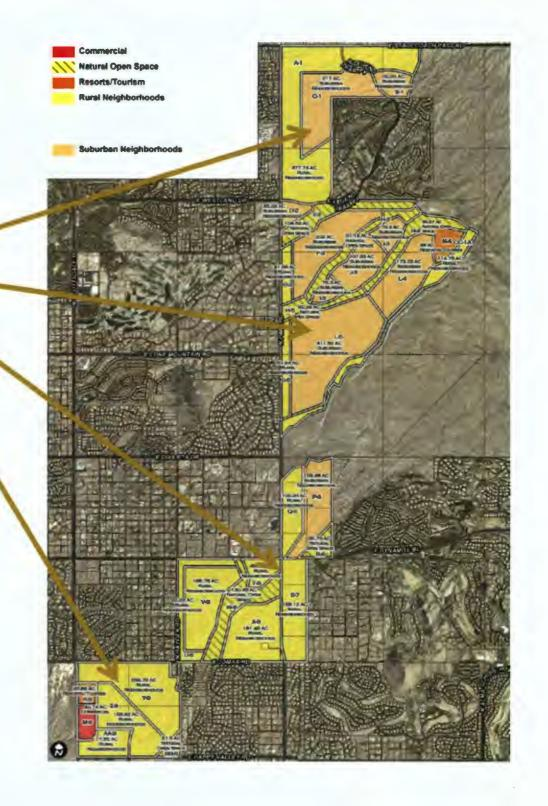
DRAFT

October 28, 2002



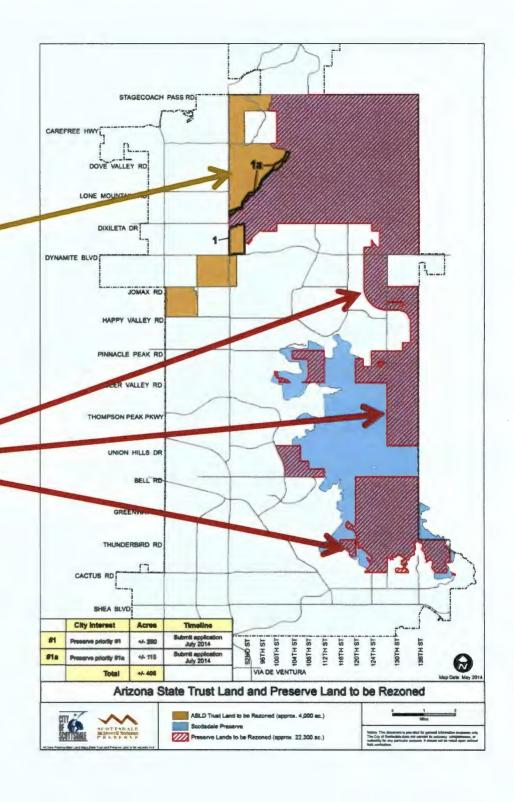
Zoning Priorities

- ASLD Lands
 - + / -4,000 acres
 - □ Conforms to GP
 - Residential



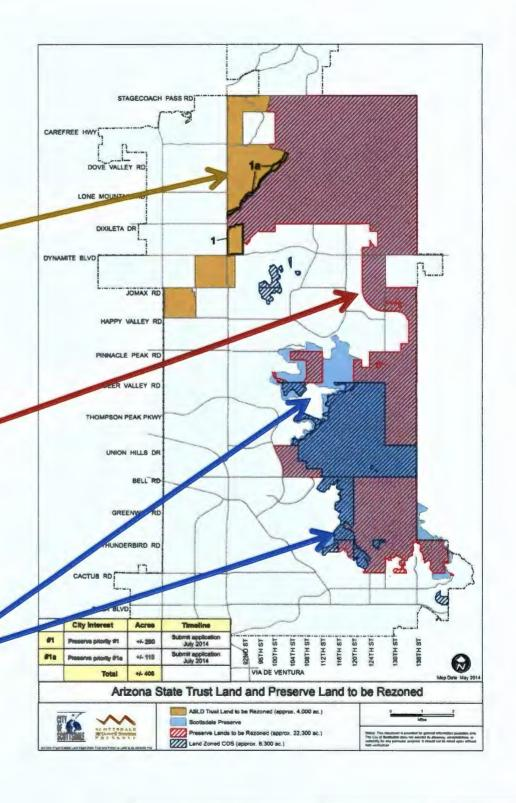
Zoning Priorities

- ASLD Lands Tan
 - $\Box + / -4,000$ acres
 - □ Conforms to GP
 - Residential
- City of Scottsdale
 - Preserve Lands
 - Rezone +/-22,300 acres
 - Conservation Open Space




Zoning Priorities

- ASLD Lands Tan
 - -+/-4,000 acres
 - □ Conforms to GP
 - **□** Residential
- City of Scottsdale
 - □ Preserve Lands
 - Rezone +/-22,300 acres
 - Conservation Open Space
 - Existing ConservationOpen Space



ASLD Land Acquisition Update

- Currently targeting City Council meeting of July 2nd for approval of:
 - Agreement between ASLD/COS and;
 - ☐ Zoning initiations for
 - □ ASLD 4,000 acres
 - □ COS Preserve 22,300 acres
 - Conservation Open Space Zoning District tie district to Preserve
 Ordinance allowances
- □ Preserve Commission at June 5th meeting voted 6-0 to confirm their support for pursuit of Parcel 1 and 1A and to include recommending support to Council for initiation of both zoning cases and amendment to COS district.







Questions?

Comments?

Item 2



June 10th, 2014

Scottsdale's McDowell Sonoran Preserve State Trust Land Acquisition Update for the City Council





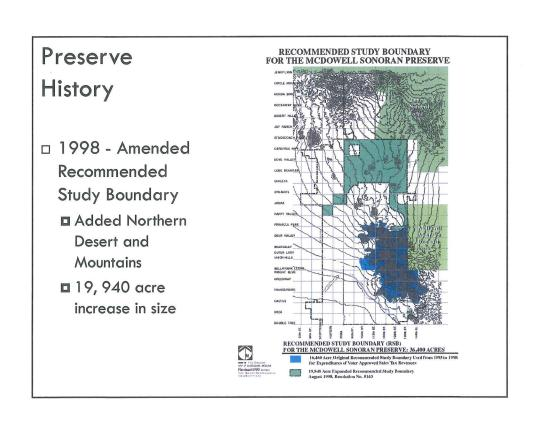
Kroy S. Ekblaw, Preserve Director

City of Scottsdale

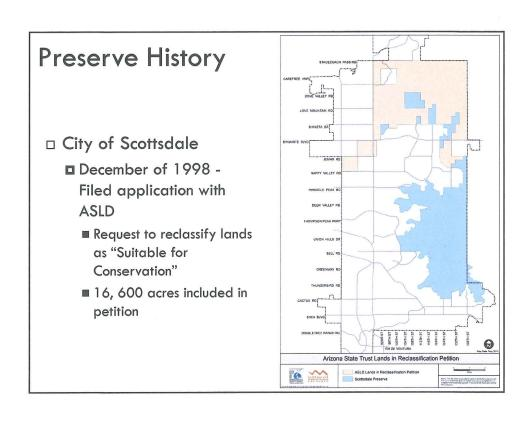
ASLD Land Acquisition Update

- $\hfill\Box$ Background and History Preserve Land Priorities
- \Box City interest in $\pm/-400$ acres of State Trust Land
- □ ASLD interest in rezoning approximately 4,000 acres of Trust Lands in North Scottsdale
 - Based on the Commissioners order of August 2001
 - Rezoning to be consistent with General Plan
- □ July 2nd Council Meeting
 - Approval of Development Agreement
 - □ Initiation of cases

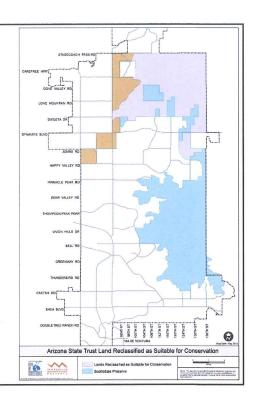
Preserve History January 1994 McDowell Sonoran Preserve O'NAMIE JOMAX HAPPY VALLEY Boundary McDowell Mountains Extra Ex



STATE TRUST LANDS IN NORTH AREA Preserve History OF MCDOWELL SONORAN PRESERVE Tonto National Forest □ Amended DOVE VALLEY Recommended Study Boundary ■ Included large areas of State Trust Lands HAPPY VALLEY PINNACLE PEAK DEER VALLEY McDowell Sonoran Preserve boundary State Trust Lands in boundary

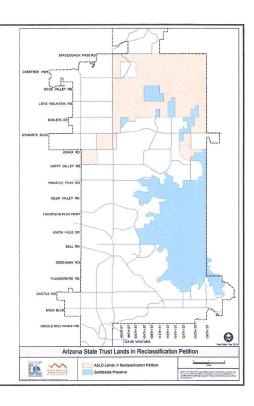


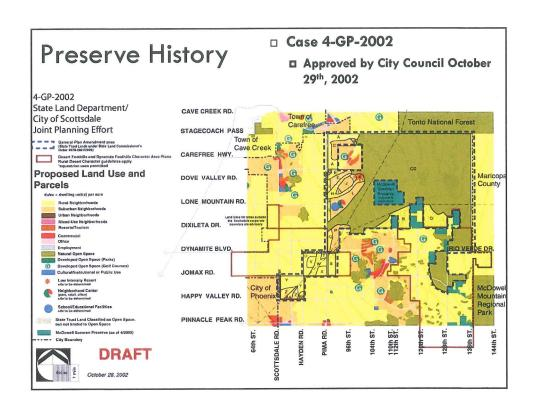
- □ ASLD
 - August 30, 2001 State Land Commissioner issued Order #078-2001/2002
 - Reclassified over 13,000 acres as "Suitable for Conservation"
 - COS to work with ASLD to accommodate an enhancement of land values to justify the extent of reclassified lands

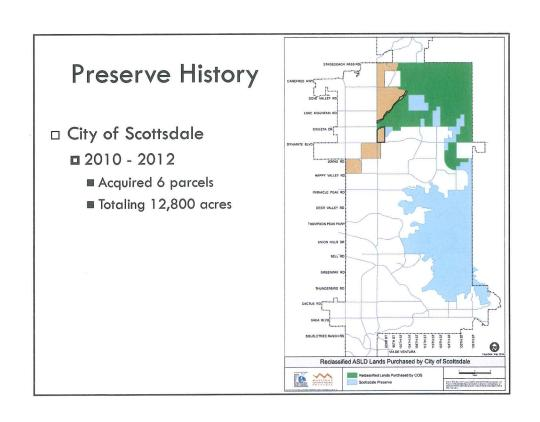


Preserve History

- □ 2001/2002 ASLD and COS
 - Joint General Plan application
 - Included all 16, 600 acres included in petition
 - One year process
 - Cooperative effort with ASLD, COS and community

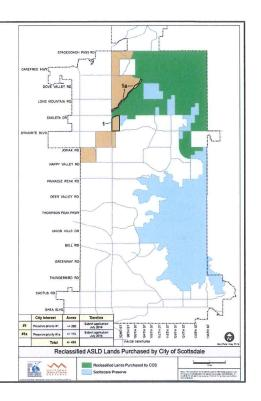






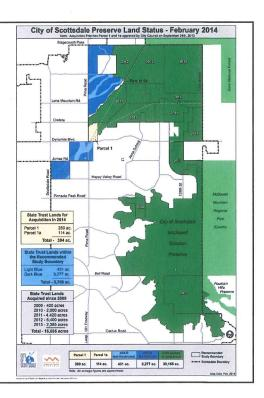
Preserve Priorities

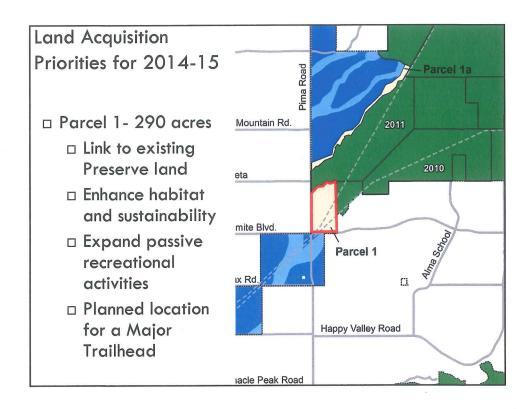
- □ City of Scottsdale
 - Next priorities for land acquisition
 - Parcel 1 290 acres
 - Parcel 1A 114 acres

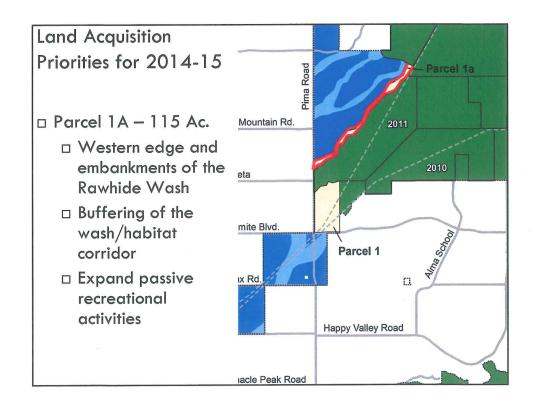


Land Acquisition Status 2014

- □ Dark Green (~30,165 ac.)
 - Protected through:
 - City Ownership
 - Zoning or Easements
- □ Recent Acquisitions
 - **■** 2009 400 ac.
 - **□** 2010 2,000 ac.
 - 2011 4,400 ac.
 - **□** 2012 6,400 ac.
 - **□** 2013 − 2,365
 - \$250M total with \$86M in grants
- □ Future Acquisitions
 - 2014/5 +/-400 ac.





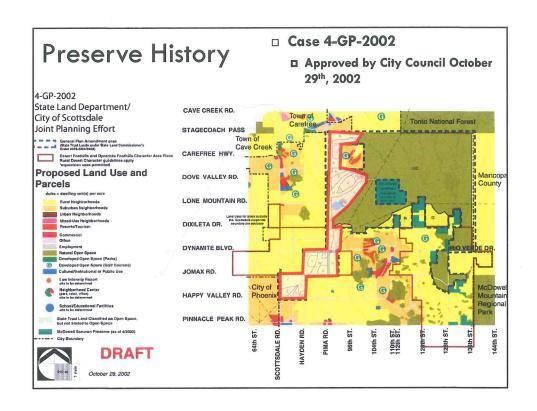


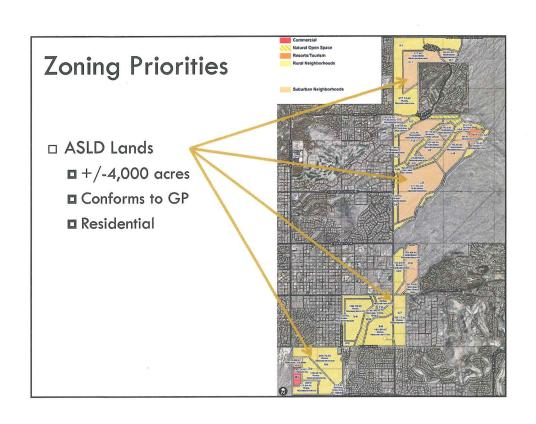
ASLD Land Acquisition Update

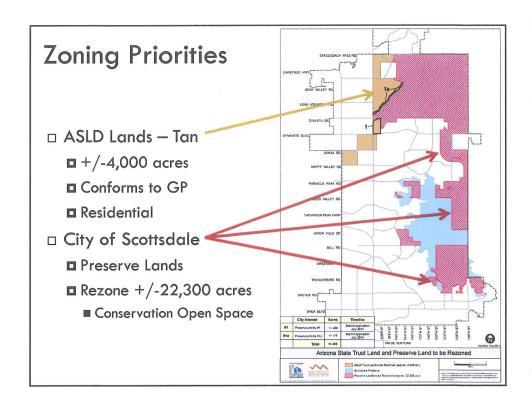
- □ City interest in parcels 1 and 1A
 - September 24, 2013 City Council authorized staff to proceed with filing applications with Az. State Land department to begin process to acquire two parcels of State Trust Land
 - May 13, 2014 City Council reconfirmed priority of continuing pursuit of parcels 1 and 1A
 - On-going discussions with ASLD

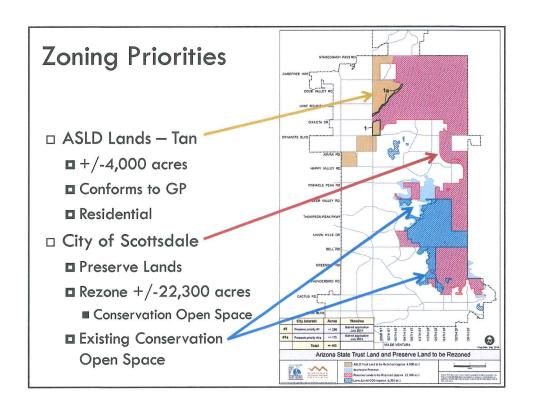
ASLD Land Acquisition

- □ City interest in parcels 1 and 1A
- □ ASLD interest in rezoning the 4,000 acres remaining from original classification request
 - Consistent with Commissioners order of August 2001 expects COS to work with ASLD to accommodate an enhancement of land values to justify the extent of reclassified lands
 - □ Consistent with General Plan (Case 4-GP-2002)
 - ASLD will be requesting initiation of a zoning case
- □ COS will also initiate a zoning case for Preserve Lands
 - To be consistent with GP Conservation Open Space zoning









ASLD Land Acquisition Update

- □ Currently targeting City Council meeting of July 2nd for approval of:
 - ☐ Agreement between ASLD/COS and;
 - □ Zoning initiations for
 - □ ASLD 4,000 acres
 - □ COS Preserve 22,300 acres
 - □ Conservation Open Space Zoning District tie district to Preserve Ordinance allowances
- □ Preserve Commission at June 5th meeting voted 6-0 to confirm their support for pursuit of Parcel 1 and 1A and to include recommending support to Council for initiation of both zoning cases and amendment to COS district.

