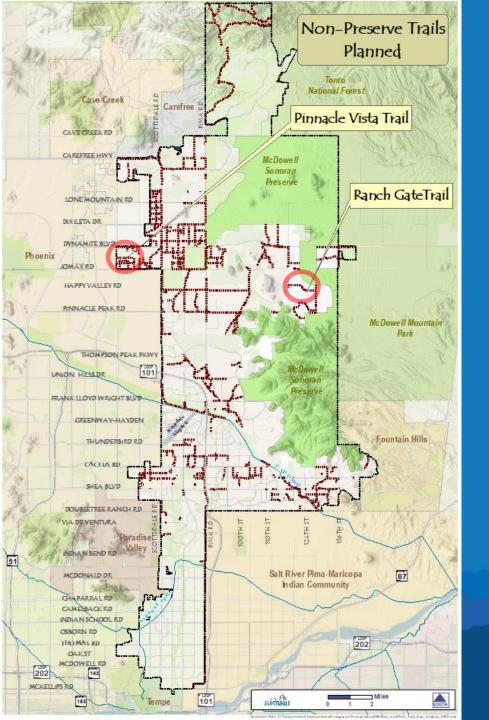
## Pinnacle Vista and Ranch Gate Planned Trail Projects

#### Virtual Public Outreach February 2021





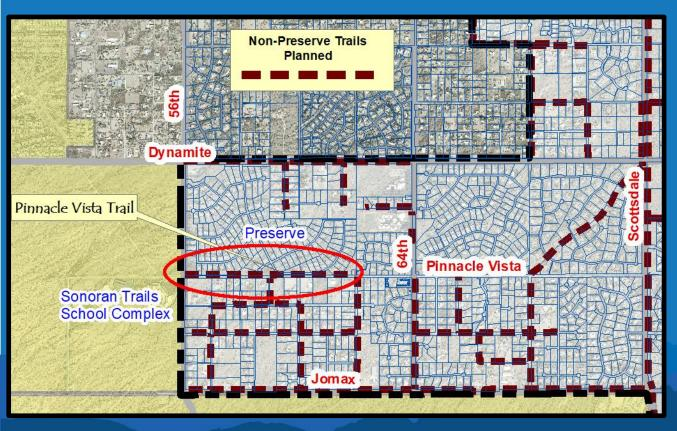
## **Trail Projects Background**

🔝 1965 Scottsdale Town Enrichment Program 🔜 1984 Design for Bikeways and Horse Trails ■ 1994 Bicycle/Pedestrian Plan 🔜 2001 General Plan 🔜 2004 Trails Master Plan **2009 Ad Hoc Trails Task Force Report 2016 Transportation Master Plan** 



### **Ranch Gate Trail**


## Pinnacle Vista Trail





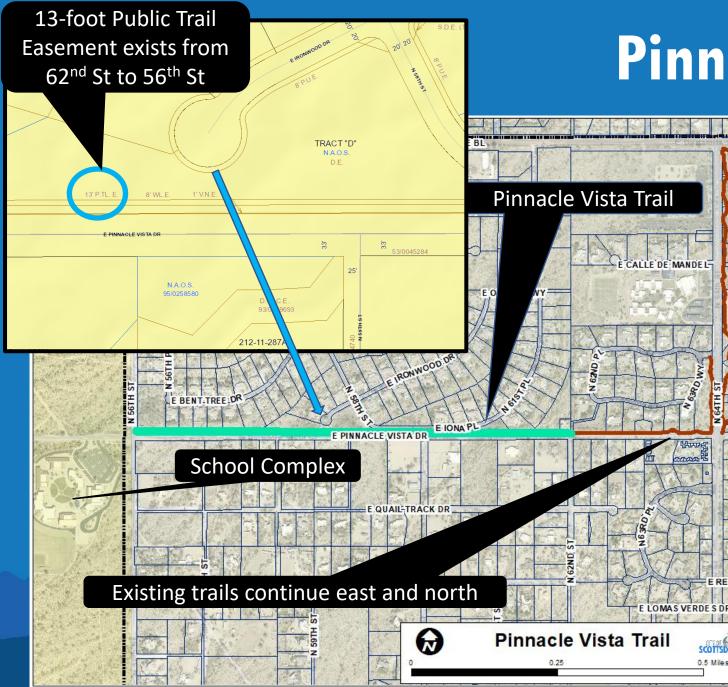


# Why prioritize these trail projects?



- Follows city's master plans
  Closes trail gaps improves connectivity
- Provides a comfortable environment
- Promotes active transportation
  Improves neighborhood quality of life





## Pinnacle Vista Trail

🔜 Supports natural environment Connects to existing trail on east side Provides better route to nearby schools Improves existing organic trail





Existing organic trail along Pinnacle Vista Dr. east of 59<sup>th</sup> Street

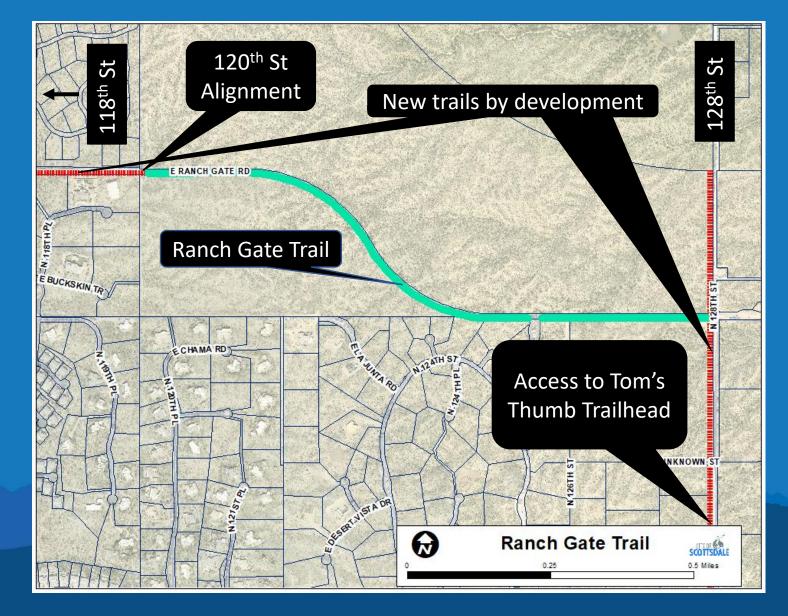




#### Newly Constructed 6-foot wide defined trail



#### **Ranch Gate Trail**



Supports natural environment


- Better route to Tom's Thumb Trailhead
- Removes active transportation from roadway

Will complete neighborhood trail system

TRANSPORTATI

#### **Next Steps**

What Do You Think? Submit your comments
 Review neighborhood feedback
 Proceed with construction if favored
 Construction completed by April 2021



#### Pinnacle Vista and Ranch Gate Planned Trail Projects

Virtual Public Outreach February 2021

Project Contact: Greg Davies, Senior Transportation Planner gdavies@scottsdaleaz.gov 480.312.7829

