70th Street Neighborhood Bikeway Study

# FACT SHEET STUDY OVERVIEW

ITY OF

As part of an effort to develop a comfortable bicycle corridor, Scottsdale Transportation is conducting a Neighborhood Bikeway Study for the 2.5-mile-long 70th Street corridor between Continental Drive to Main Street. The project will connect the southern city boundary to Old Town Scottsdale and engage several neighborhoods.

MARICOPA

ASSOCIATION of

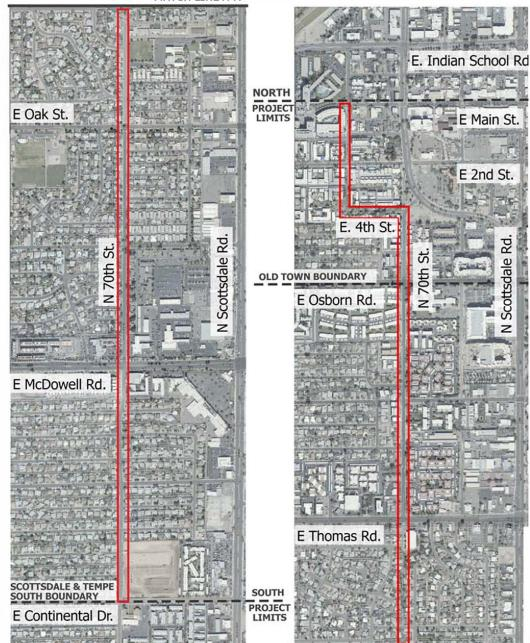
GOVERNMENTS

The 70th Street Neighborhood Bikeway Study is a community-driven project that will develop a consistent corridor that prioritizes the comfort of bicyclists; evaluates the Americans with Disabilities Act (ADA) accessibility; completes bicycle gaps along the corridor; addresses utilities, drainage, and flooding issues; and provides opportunities for route wayfinding.

Implementation of this project is subject to funding and potential phasing. Maricopa Association of Governments (MAG) is funding this project study through the Design Assistance Program. The consultant team includes Harrington Planning + Design (primary consultant on land planning and project design), T.Y.Lin International Group (sub-consultant on transportation design) and Traffic Research & Association (sub-consultant on transportation and circulation observations).

# 70TH STREET PROJECT MAP

A



**PROJECT SCHEDULE** 

Scottsdale Transportation encourages the community to provide valuable feedback to the design team through two virtual public meetings.





# **EXHIBIT BOARDS**

There are five exhibit boards for Open House No 1. The boards offer a visual summary of the project study and data collection.

Board	Purpose
Fact sheet (F.S 0.1)	Project introduction
Existing sections (E.S 1.0, E.S 1.1, E.S 1.2)	Showing existing typical conditions
Potential solutions (P.S 2.0)	Showing design options

## **OPEN HOUSE NO. 1**



Harrington Planning + Design





N.T.S

FACT SHEET F.S 0.1 Page 1 of 5 November 2020



MARICOPA ASSOCIATION of GOVERNMENTS

# **70th Street Neighborhood Bikeway Study**

# **EXISTING SECTIONS SEGMENT 2**



## **60' TYPICAL RIGHT-OF-WAY EXISTING**

- Missing sidewalks and ramps at west side of 70th Street
- Existing bicycle facilities
- below FHWA bikeway class - Locations with overhead
- utilities - "No Parking" signs on both
- sides of the road
- Non-ADA compliant ramps

60' TYPICAL **RIGHT-OF-WAY EXISTING** 

at east side of 70th Street Existing bicycle facilities below FHWA bikeway class - Locations with overhead

- On-street parking on both

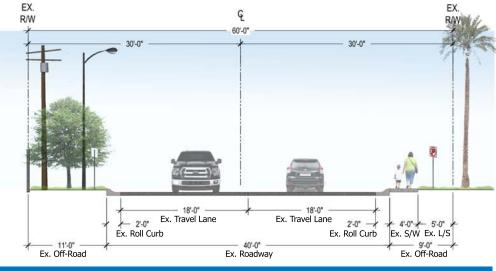
- Non-ADA compliant ramps

sides of the road.

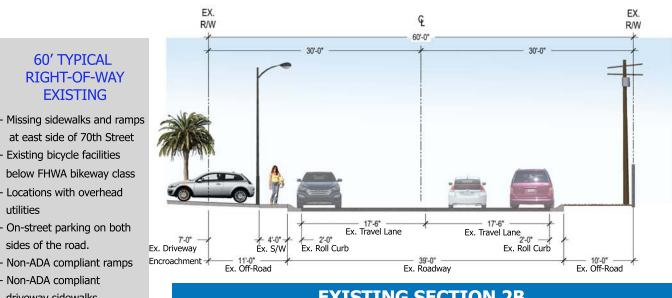
- Non-ADA compliant

driveway sidewalks

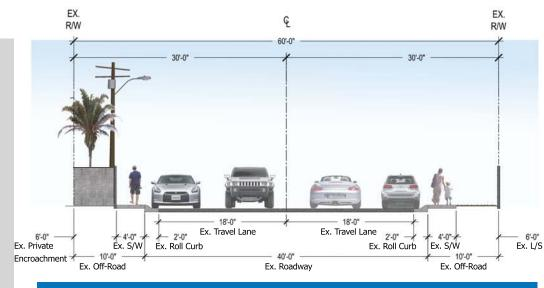
utilities



# **EXISTING SECTION 2A**

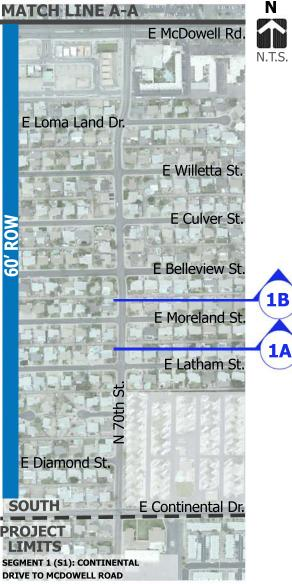


# **EXISTING SECTION 2B**



## **EXISTING SECTION 1A**

**SEGMENT 1** 



### 60' TYPICAL **RIGHT-OF-WAY EXISTING**

- Existing bicycle facilities below FHWA bikeway class - Locations with overhead
- utilities. - On-street parking on both sides of the road
- Private wall encroachment
- in right-of-way - Non-ADA compliant
- sidewalks and ramps
- Missing ramps

FX.

R/W

q

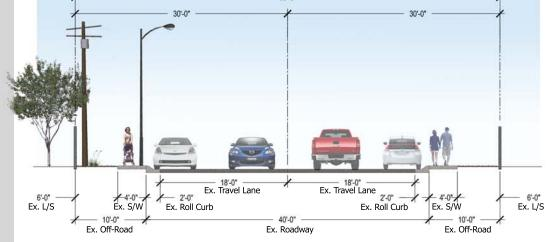
EX. R/W

### 60' TYPICAL **RIGHT-OF-WAY** EXISTING

- Existing bicycle facilities below FHWA bikeway class
- Locations with overhead utilities
- On-street parking on both sides of the road
- Non-ADA compliant sidewalks and ramps
- Missing ramps

Note: Glossary can be found on

the project website.



## **EXISTING SECTION 1B**

## **OPEN HOUSE NO. 1**

Harrington Planning + Design





Traffic Research & Analysis, Inc

**EXISTING SECTIONS** E.S 1.0 Page 2 of 5 November 2020



MARICOPA ASSOCIATION of GOVERNMENTS 70th Street Neighborhood Bikeway Study

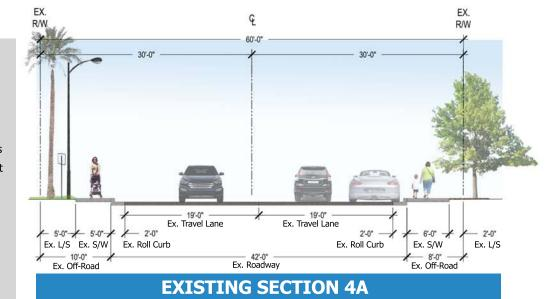


# EXISTING SECTIONS SEGMENT 4



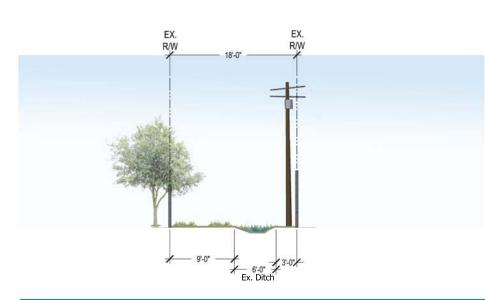
#### 60' TYPICAL RIGHT-OF-WAY EXISTING

- Existing bicycle facilities
- below FHWA bikeway class - "No Parking" signs on west
- side of the road - Non-ADA compliant ramps

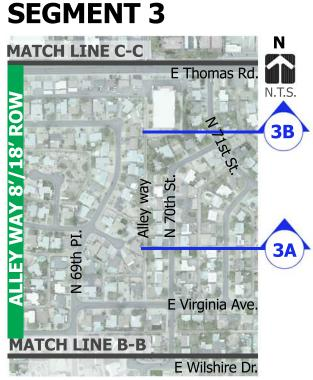


#### 18' TYPICAL RIGHT-OF-WAY ALLEY WAY EXISTING

- Missing bike and pedestrian facilities
- Locations with overhead utilities
- Flood irrigation ditch and underground pipe

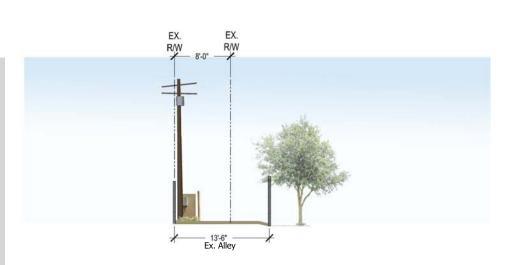


# **EXISTING SECTION 3A**



#### 8' TYPICAL RIGHT-OF-WAY EXISTING

- Missing bike and pedestrian facilities
- Locations with overhead utilities



SEGMENT 3 (S3): WILSHIRE DRIVE TO THOMAS ROAD - Locations with utility boxes and bollards

## **EXISTING SECTION 3B**

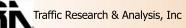
Note: Glossary can be found on the project website.

## **OPEN HOUSE NO. 1**



Harrington Planning + Design





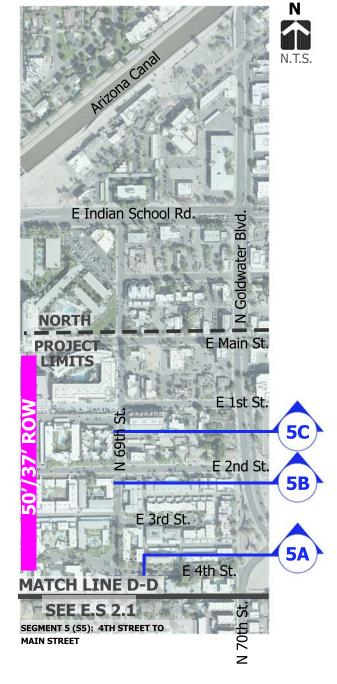
EXISTING SECTIONS E.S 1.1 Page 3 of 5 November 2020



**70th Street Neighborhood Bikeway Study** 

# **EXISTING SECTIONS**

# **SEGMENT 5**



#### 50' TYPICAL **RIGHT-OF-WAY EXISTING**

- Missing sidewalks and ramps at north side of 4th Street.
- Existing bicycle facilities
- below FHWA bikeway class
- Missing street light
- On-street parking on both sides of the road
- Non-ADA compliant ramps

37' TYPICAL

**RIGHT-OF-WAY** 

**EXISTING** 

- Missing sidewalks and ramps

below \*FHWA bikeway class

- On-street parking on both

- Non-ADA compliant ramps

50' TYPICAL

**EXISTING** 

sides of the road - Non-ADA compliant

sidewalks and ramps

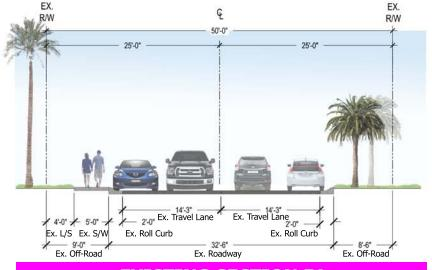
- Non-ADA Driveway

- Missing street light

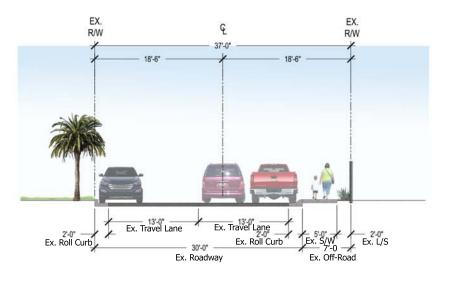
sides of the road

- Non-ADA Driveway

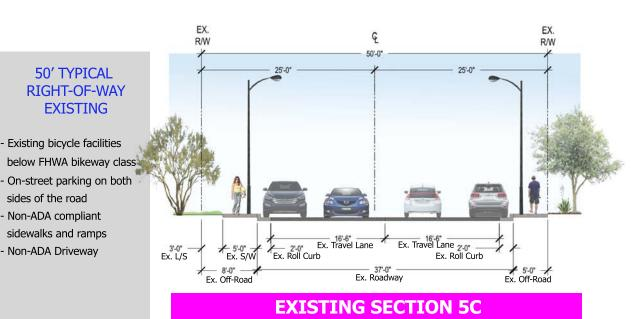
at north side of 4th Street - Existing bicycle facilities



## **EXISTING SECTION 5A**



# **EXISTING SECTION 5B**

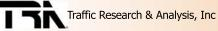


Note: Glossary can be found on the project website.

### **OPEN HOUSE NO. 1**

Harrington Planning + Design





EXISTING SECTIONS E.S 1.2 Page 4 of 5 November 2020



**70th Street Neighborhood Bikeway Study** 



# **POTENTIAL SOLUTIONS Bikeway**



Conventional bike lane with one side on-street parking



Buffered bike lane without on-street parking



Sharrow with on-street parking on both sides (cars can share the lane with bicyclists )



Potential off-street route solution

# **Traffic Calming Device**



# **Wayfinding Sign**



## **OPEN HOUSE NO. 1**



Harrington Planning + Design

speeds





POTENTIAL SOLUTIONS P.S 2.0 Page 5 of 5 November 2020