

Revitalization in the McDowell Road Corridor

Before and After Development: A Pictorial Presentation

OCTOBER 2016



BEFORE AND AFTER DEVELOPMENT: A PICTORIAL PRESENTATION OCTOBER 2016

CITY COUNCIL

Mayor W.J. "Jim" Lane Suzanne Klapp Virginia Korte Kathleen Littlefield Linda Milhaven Guy Phillips David Smith

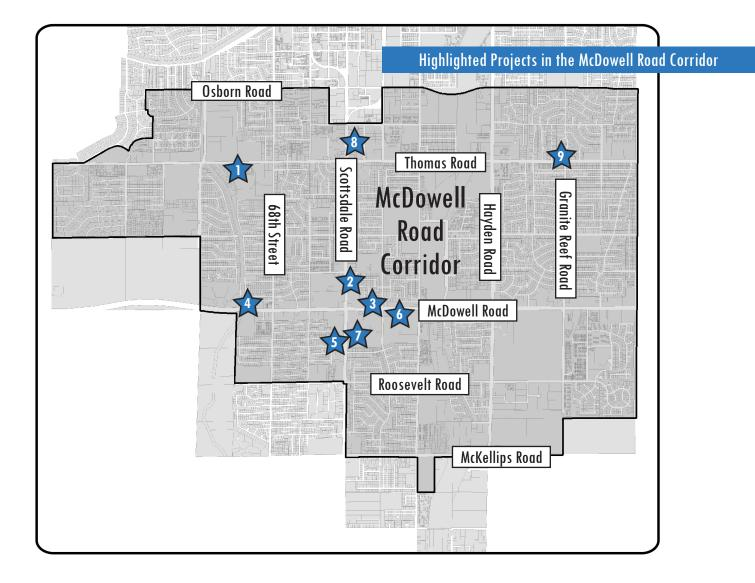
ACTING CITY MANAGER Brian Biesemeyer


PROJECT STAFF

Randy Grant, Planning and Development Director Tim Curtis, AICP, Current Planning Director Jeff Ruenger, Planning Administration Manager Steve Venker, Planning and Design Services Manager Erin Perreault, AICP, Long-Range Planning Manager Kristi Perikly, GISP, Technology Specialist Casey Steinke, Planning Specialist

SPECIAL THANKS

Kelly Corsette, Communications and Public Affairs Director Mike Phillips, Public Affairs Manager Taylor Reynolds, Senior Planner Brandon McMahon, Associate Planner The following are examples of recently completed projects that represent revitalization in the McDowell Road Corridor. This report is one of a series that will be produced quarterly to highlight projects throughout the community where significant reinvestment is occuring. These projects resulted as the combination of private investment and adherence to the City of Scottsdale's quality design guidelines and expectations.





Diamanté

A new two-story multi-family residential building with 144 units on a ±9.84 acre site, located near the southwest corner of Thomas Road and 68th Street.




Enterprise Rent-A-Car

Site, landscape, and building renovations to modernize an existing ±2,980 square feet commercial building on a ±1.07 acre site, located near the northeast corner of Scottsdale Road at McDowell Road.



Hertz Car Sales

Site, building, landscape, and lighting improvements made to the car rental dealership, located near the northeast corner of Scottsdale Road and McDowell Road.



Las Aguas

A new multi-family residential community with 154 units and three stories on ±5 acres, located near the northwest corner of McDowell Road and 68th Street.




McFate Brewery

A new micro-brewery and restaurant on $\pm 10,200$ square feet of a $\pm 15,251$ square feet existing building with $\pm 3,000$ square feet of new patio on a ± 2.15 acre site, located near the southwest corner of McDowell Road and Scottsdale Road.



San Travesia

A new multi-family development with 572 residential units within 26 three-story buildings, all on a ±27.5 acre site, located near the southeast corner of 74th Street and McDowell Road.





Two four-story office buildings and a five-level parking structure on a ±9.92 acre site, located on the southeast corner of Scottsdale Road and SkySong Boulevard.



The TOMSCOT

A new four-story mixed-use development with 282 residential units and ±10,478 square feet of commercial space on roughly 6.1 acres, located near the northeast corner of Scottsdale Road and Thomas Road.



Zara Court

A new subdivision with six new single-family homes on ±1.4 acres, located near the northwest corner of Thomas Road and Granite Reef Road.

PROJECT TEAM CONTACT INFORMATION

Jeff Ruenger Planning Administration Manager 480.312.4208 jruenger@scottsdaleaz.gov

Kristi Perikly, GISP Technology Specialist 480.312.2867 kperikly@scottsdaleaz.gov

Casey Steinke Planning Specialist 480.312.2611 csteinke@scottsdaleaz.gov